WMO Space Programme

## SATELLITE DATA REQUIREMENTS FOR RA III AND RA IV

# SURVEY REPORT

WMO

2014



World Meteorological Organization Weather • Climate • Water

Submitted by Diego Souza, Luiz A. T. Machado and Estela Collini

#### © World Meteorological Organization, 2014

The right of publication in print, electronic and any other form and in any language is reserved by WMO. Short extracts from WMO publications may be reproduced without authorization, provided that the complete source is clearly indicated. Editorial correspondence and requests to publish, reproduce or translate these publications in part or in whole should be addressed to:

Chairperson, Publications Board World Meteorological Organization (WMO) 7 bis, avenue de la Paix P.O. Box No. 2300 CH-1211 Geneva 2, Switzerland

Tel.: +41 (0)22 730 84 03 Fax: +41 (0)22 730 80 40 E-mail: Publications@wmo.int

## TABLE OF CONTENTS

1.	INTR	ODUCTION	4
		Motivation	
		FICIPATION IN THE SURVEY (Q1 and Q2)	
		OF SATELLITE SYSTEMS (Q3 – Q5 and Q10)	
	3.1	USE OF CURRENT AND FUTURE GENERATION OF SATELLITES (Q3A and Q3B)	
	3.2	MAIN USE OF SATELLITE DATA (Q4)	
		CONTEXT OF SATELLITE DATA USAGE (Q10)	
		DATA TIMELINESS (Q5)	
4.		A RECEIVING AND ACCESS (Q6 – Q8)	
		CURRENT AND FUTURE RECEIVING MECHANISM (Q6A and Q6B)	
		DIRECT READOUT STATIONS (Q7)	
	4.3	GEONETCast/EUMETCast AWARENESS (Q8)	15
5.		A COLLABORATION AND RESOURCES CONTRIBUTION (Q11 and Q12)	
		ATEGIES TO OPTIMIZE REGIONAL DATA DISTRIBUTION AND DISSEMINATION	

#### APPENDICES

- A. Invitation e-mail
- B. WMO letter of recommendation
- C. RAIII and RAIV user survey
- D. Answers in detail
- E. Additional commentaries from users
- F. List of acronyms
- G. Data Requirements Table

#### **EXECUTIVE SUMMARY**

Formulating Region-based requirements for satellite data access and exchange is one of the important steps of the Integrated Global Data Dissemination Strategy (IGDDS) Implementation Plan and recognized by WMO as a priority (see ET-SUP-7/Doc. 6.2.1).

This issue has been addressed for RA III and RA IV, through a Satellite Data Requirements Task Team established in June 2009 by the Secretary General of WMO. The Task Team prepared an inventory of dissemination systems available in Regions III and IV with details on their coverage, data rate, and provisions for sustainability of these systems.

The Secretary-General of WMO invited Members in RA III and RA IV to nominate candidates for a standing regional coordination group.

The Group has met by teleconference five times, and the regional survey was one of the topics addressed in each meeting, as follows:

In the first meeting, the **possibility** to perform the survey was discussed.

In the second meeting, the **strategy** to apply and disseminate the survey was discussed.

In the third meeting, the Group defined the survey **deadline** and the **areas** of responsibility for each group member.

In the fourth meeting, WMO provided a **letter** supporting the survey and after it, the application of the questionnaire has started.

In the fifth meeting, INPE provided **feedback** about the survey preliminary results.

We received 46 questionnaires answered by institutions from 12 countries (Argentina , Aruba , Barbados , Brazil , Canada , Chile , Colombia , Costa Rica , Ecuador , Peru , Trinidad and Tobago and Uruguay ), 7 from RAIII and 5 from RAIV, with substantial participation from institutions in Brazil and Argentina (69% of total).

The compilation of the results in graphs clearly showed the percentage of responses for each question proposed in the survey.

The key **results** of the survey are:

- Satellite data use is greatly distributed in a variety of areas, contexts and satellites, and is most used for research and development means, education and trainning, weather forecasts and warnings and climate predictions and assessments.
- Both near-real time and historical data are important for the community
- Approximately half of the community is interested in buying direct readout stations for the next satellite generation, but the great majority of them have great difficulties related to the high investment required
- The interest in using the DVB-S receiving method is considerably increasing
- Part of the community doesn't know the GEONETCast broadcast system
- The majority of the community would like to distribute their products using a dedicated broadcast system
- A considerable part of the community would be ready or consider contributing to a wide data distribution system by allocating financial and technical resources

The **strategies** to be applied in order to optimize the regional data distribution and dissemination are:

- Broadcast the Data Requirements list products.
- Instruct the community about the Data Requirements table and its use.
- Develop a user friendly-application that will act as a bridge between data and applications.
- Stimulate the provision of data (upload) by users.
- Instruct the user community about the GEONETCast-Americas system, since approximately 25% of users do not know the system. Clarify the Region on the GNC-A receiving station and its cost

- Provide training for use, installation and reception of data.
- Continue to upgrade the data requirement list
  Open a channel to hear the needs of the users and the contact with data providers

## 1. INTRODUCTION

#### 1.1 Motivation

In order to achieve a more structured and organized communication between users and satellite data providers for weather, water, and climate applications from the community, a regional survey was developed by the Coordination Group on Satellite Data Requirements for Region III and Region IV (Americas and the Caribbean).

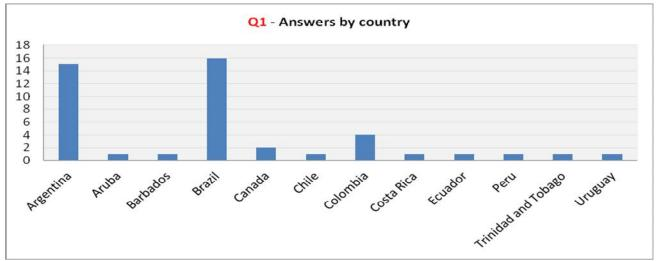
Pursuing a Region-based satellite data dissemination approach and related capacity building can only be effective if the needs and challenges of users are known and well documented. The Group regularly reviews sources of regional needs and undertakes, as needed, further information gathering, such as this survey, to ensure that views of WMO Members in the Region are adequately represented.

#### 2. PARTICIPATION IN THE SURVEY (Q1 and Q2)

We received 46 questionnaires answered by institutions from 12 countries (Argentina , Aruba , Barbados , Brazil , Canada , Chile , Colombia , Costa Rica , Ecuador , Peru , Trinidad and Tobago and Uruguay ), 7 from RAIII and 5 from RAIV, with substantial participation from institutions in Brazil and Argentina (69% of total).

Answers by Country					
Country	Region	Number of answers			
Argentina	III (S America)	15			
Aruba	IV (N&C America &C)	1			
Barbados	IV (N&C America &C)	1			
Brazil	III (S America)	16			
Canada	IV (N&C America &C)	2			
Chile	III (S America)	1			
Colombia	III (S America)	4			
Costa Rica	IV (N&C America &C)	1			
Ecuador	III (S America)	1			
Peru	III (S America)	1			
Trinidad and Tobago	IV (N&C America &C)	1			
Uruguay	III (S America)	1			

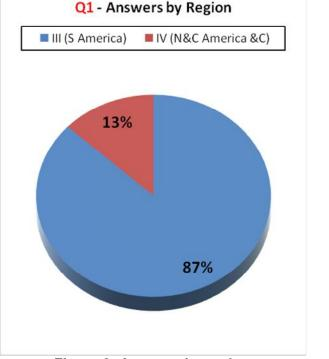
## Table 1: Answers by country





	Regional Representation								
WMO Region	Number of	% of all member	% of all Member countries	NMHS		Regional/inter national		Othor	Total number
III (S America)	13	6.88	53.85	14	8	4	14	0	40
IV (N&C America &C)	26	13.76	19.23	5	0	0	1	0	6
All	189			19	8	4	15	0	46

## Table 2: Regional Representation



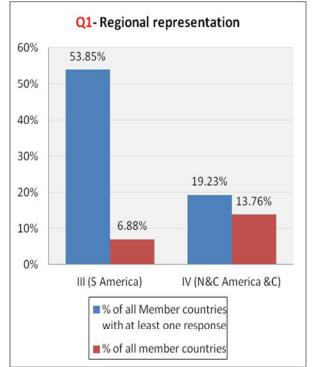


Figure 2: Answers by region

Figure 3: Regional representation

This turn-out is better than in the WMO 2012 Survey for RAIII (where 14 responses were collected) but poorer for RAIV (44 – including 20 from the US).

The areas of responsibility for the Survey agreed on the telecomferences were as follows:

Estela Collini (SNM, Argentina): Argentina, Uruguay, Bolivia, Paraguay and Chile.

Luiz Machado and Diego Souza (INPE, Brazil): Brazil, Peru, Venezuela and Ecuador.

David Bradley and Shannon Kaya (Environment Canada): Canada.

O. Gonzales and Paola Barbosa (IDEAM, Colombia): Colombia, Guyana, Surinam.

Bryan Thomas (Met Service, Trinidad and Tobago): Antigua and Barbuda, Bahamas, Barbados, Belize, BCT, Costa Rica, Cuba, Curaçao and Sint Maarten, Dominica, Dominican Republic, El Salvador, France (Martinique, Guadeloupe), Guatemala, Haiti, Jamaica, Mexico, Netherlands (Aruba), Nicaragua, Panama, Saint Lucia, Trinidad and Tobago.

The compilation of the results was conducted by Luiz Machado and Diego Souza, from INPE, Brazil.

## Table 3: Type of organization

i abie el i jpe el el gamzatien					
Q2	Answers	%			
National meteorological/hydrological service	19	41.30			
Other operational governmental agency	8	17.39			
Regional organization	4	8.70			
Research/academic institution	15	32.61			
Other	0	0.00			
Total	46				

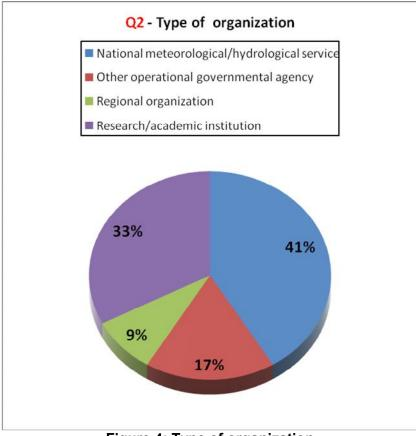


Figure 4: Type of organization

19 (41,30%) answers were provided from national meteorological / hydrological services, 4(8,69%) from regional / international organizations, 15 (32,60%) from research and academic institutions and 8 (17,39%) from other operational governmental agencies.

## 3. USE OF SATELLITE SYSTEMS (Q3 – Q5 and Q10)

In the current satellite generation, the Region is mostly obtaining data from the following satellites: Aqua / Terra (54.35%), GOES- E (43.48%), TRMM (39.13%), Meteosat - 10 (34.78%) and Landsat (32.61%). Other satellites where mentioned, like GOES-W (26.09%), METOP (19.57%), SPOT (19.57%), SAR Missions (19.57%), POES (17.39%), Aquarius / SAC-D (15.22%), CBERS (15.22%), DMSP (13.04%), NPP (8.70%), Jason (6.52%), Cloudsat/Calipso (4.35%), COSMIC (2.17%), Oceansat (2.17%), SMOS (2.17%), and other (26,09%).

For the near future (2016) / new generations, the community expressed interest in data from GOES -R (52.17%), Landsat (28.26%), METOP (17.39%), Sentinel-2 (17.39%), Sentinel-3 (17.39%), Sentinel-1 (15.22%), SMAP (13.04%), GPM (8.70%), JPSS (6.52%), FY-3 (6.52%), GCOM-W (6.52%), Jason-CS (6.52%), ADM-Aeolus (2.17%) and other (30.43%).

## 3.1 USE OF CURRENT AND FUTURE GENERATION OF SATELLITES (Q3A and Q3B)

Table 4: Current generation					
Q3A	Answers	%			
GOES-E	20	43.48%			
GOES-W	12	26.09%			
Meteosat-10	16	34.78%			
METOP	9	19.57%			
CBERS	7	15.22%			
POES	8	17.39%			
Aqua/Terra	25	54.35%			
DMSP	6	13.04%			
Cloudsat/Calipso	2	4.35%			
FY-3	0	0.00%			
METEOR-M	0	0.00%			
NPP	4	8.70%			
SPOT	9	19.57%			
Oceansat	1	2.17%			
GOSAT	0	0.00%			
Landsat	15	32.61%			
Aquarius/SAC-D	7	15.22%			
SMOS	1	2.17%			
SAR Missions	9	19.57%			
Jason	3	6.52%			
TRMM	18	39.13%			
Megha-Tropiques	0	0.00%			
НҮ	0	0.00%			
COSMIC	1	2.17%			
Other	12	26.09%			

Q3A - Others mentioned		
Resourcesat-1	1	
Meteosat-08	1	
IKONOS	1	
Quikbird	1	

Table 5: Future generation				
Q3B	Answers	%		
GOES-R	24	52.17%		
JPSS	3	6.52%		
METOP	8	17.39%		
Sentinel-3	8	17.39%		
Sentinel-1	7	15.22%		
Sentinel-2	8	17.39%		
FY-3	3	6.52%		
Landsat	13	28.26%		
GCOM-W	3	6.52%		
SMAP	6	13.04%		
ADM-Aeolus	1	2.17%		
GPM	4	8.70%		
Jason-CS	3	6.52%		
Other	14	30.43%		

Q3B - Others		
mentioned		
Resourcesat-1	1	

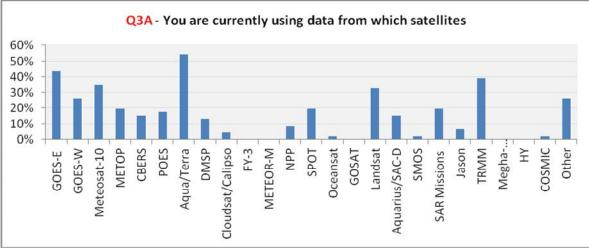


Figure 5: Current generation of satellites data usage

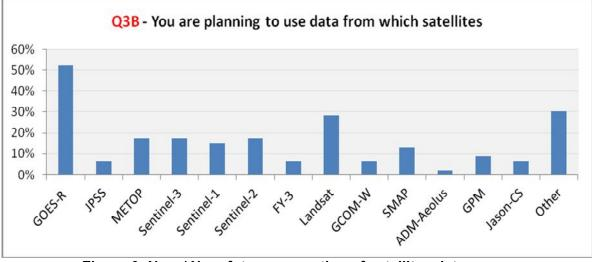


Figure 6: New / Near future generation of satellites data usage

This wide variety of satellites reinforce the need for a mechanism of organization, an inventory of dissemination systems available in Regions III and IV with details on their coverage, data rate, and provisions for sustainability of these systems. This is accomplished with the Data Requirements Table (Appendix G).

The table should be constantly upgraded, to fit the new range of satellites over the years, and constantly reviewed by providers and users alike.

#### 3.2 MAIN USE OF SATELLITE DATA (Q4)

Q4	Answers	%
Weather forecasts and warnings	23	50.00%
Climate predictions and assessments	23	50.00%
Hydrological forecasts, warnings and assessments	14	30.43%
Oceanography and marine meteorology	15	32.61%
Space weather applications	3	6.52%
Disaster mitigation and preparedness	22	47.83%
Land monitoring (e.g., for agriculture)	17	36.96%
Environmental assessments	17	36.96%
Socio-economic mapping	5	10.87%
Research and development	32	69.57%
Education and training	26.00	56.52%
Other (please specify)	5	10.87%

#### Table 6: Main use of satellite data

Q4 - Others mentioned	
Sea Ice	1

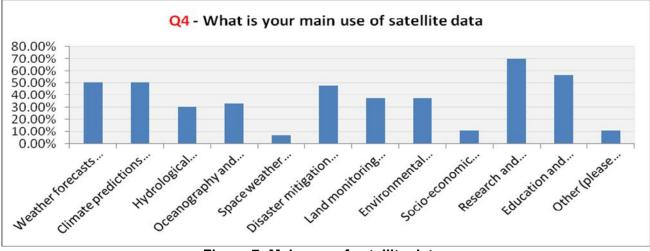


Figure 7: Main use of satellite data

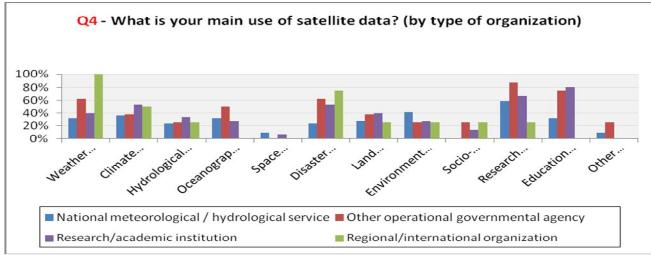


Figure 8: Main use of satellite data (by type of organization)

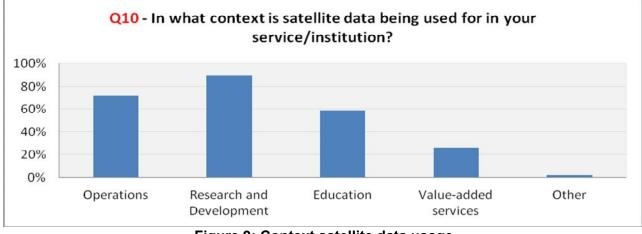
The survey covered the following areas of data use: Research and development (69.57%), Education and training (56.52%), Weather forecasts and warnings (50%), Climate predictions and assessments (50%), Disaster mitigation and preparedness (47.83%), Environmental assessments (36.96%), Land monitoring (36.96%), Oceanography and marine meteorology (32.61%), Hydrological forecasts, warnings and assessments (30.43%), Socio-economic mapping (10.87%) and Space weather applications (6.62%). We got responses from all areas contemplated in the survey, which granted a wider view of the community needs.

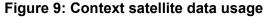
The results showed that the satellite data use is greatly distributed in this variety of areas. One can note a considerable support for research and development; this is probably due to the broad communities covered by this survey. As only few Institutions have operational task we need to consider this trend in our result.

## 3.3 CONTEXT OF SATELLITE DATA USAGE (Q10)

Table 7. Context Satenite uata usaye				
Q10	Answers	%		
Operations	33	71.74%		
Research and Development	41	89.13%		
Education	27	58.70%		
Value-added services	12	26.09%		
Other	1	2.17%		

## Table 7: Context satellite data usage





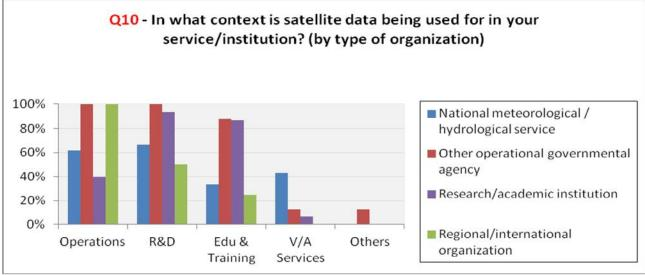


Figure 10: Context satellite data usage (by type of organization)

## 3.4 DATA TIMELINESS (Q5)

Q5	Answers			
Near-real time data (timeliness 0-48 hours)	11			
Historical data	3			
Both are equally important to me	32			
Total	46			



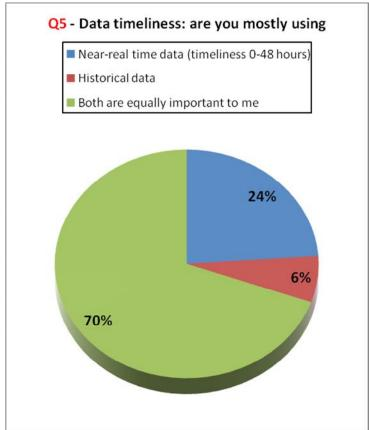


Figure 11: Data timeliness

With regards to the data latency, 6% of the institutions are interested only on historical data, 24% in real time data and 70% are interested in both. An optimized regional data distribution and dissemination system should consider this, providing a comprehensive and well documented set of products with ease of access for near-real time data and a reliable database for historical data.

## 4. DATA RECEIVING AND ACCESS (Q6 – Q8)

## 4.1 CURRENT AND FUTURE RECEIVING MECHANISM (Q6A and Q6B)

#### Table 9: Current Receiving Mechanism

Q6A	Answ.	%
Direct readout (e.g., HRPT)	16	34.78
GTS point-to-point	3	6.52
Internet (ftp, http)	38	82.61
DVB-S/S2: GEONETCast-		
Americas	3	6.52
DVB-S/S2: EUMETCast-Americas	13	28.26
Other	4	8.70

#### Table 10: Future Receiving Mechanism

Q6B	Answ.	%
Direct readout (e.g., HRPT)	20	43.48
GTS	6	13.04
Internet (ftp, http)	21	45.65
DVB-S/S2: GEONETCast- Americas	15	32.61
DVB-S/S2: EUMETCast-Americas	14	30.43
Other	3	6.52

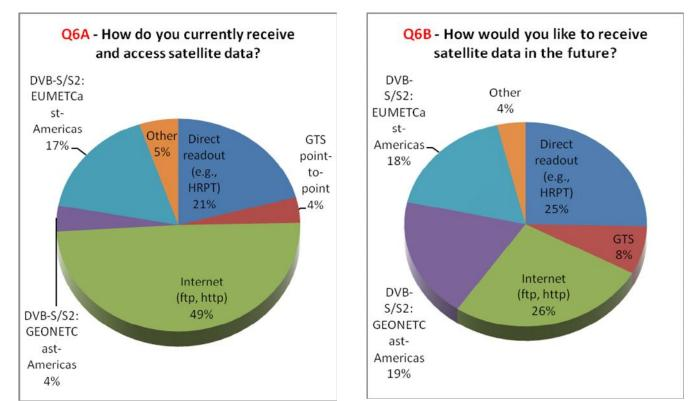


Figure 12: Current Receiving Mechanism Figure 13

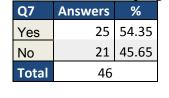


Currently, half of the users receive data using the internet, 21% use the DVB-S standard, 21% use direct readout stations and 4% use GTS.

The websites mentioned were from NOAA, NCEP, JAXA and ESA, and one is using Geoportals. Also, some data providers were mentioned (CONAE, NASA, NOAA, INPE and USGS). Three institutions declared to be using a GVAR system.

For the future, those interested in receiving data via DVB-S almost doubles (37%).

## 4.2 DIRECT READOUT STATIONS (Q7)





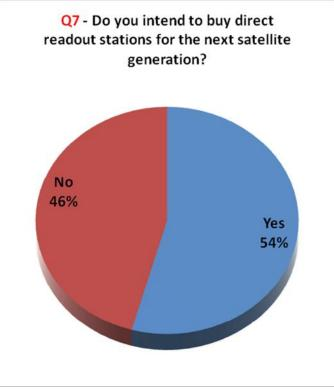


Figure 14: Direct Readout buying intention

More than half of the community (54%) have interest in acquiring direct readout stations for the next generation of satellites, but most of them have difficulties related to the high investment required. Two institutions will acquire a station (not specified) depending on the budged available and one institution has the bidding in process (not specified also). One institution is considering this option in its operational area.

As expected, the largest investment will be for the GOES-R stations (3 institutions confirmed the acquisition of GOES-R Direct Readout Stations).

The user needs clarification about the costs and operation of a direct readout station. It is not clear to the user what they need to have to receive the new satellite generation.

## 4.3 GEONETCast/EUMETCast AWARENESS (Q8)

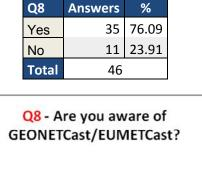


Table 12: GEONETCast/EUMETCast awareness

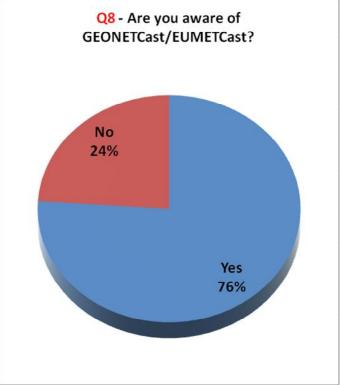


Figure 15: GEONETCast/EUMETCast awareness

24% of the community still does not know the GEONETCast system. Great part of the answers was from DVB-S users, so this number might be much higher.

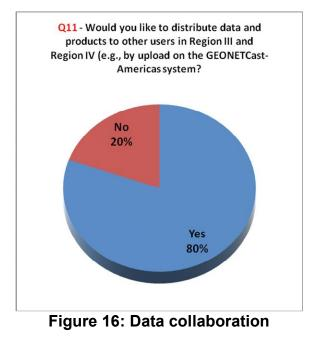
One user commented that he doesn't know how to manipulate the data received (the GeoTIFF format was mentioned, for its use on data manipulation, not just visualization). This, along with the difficulties in the acquisition of direct readout stations, enables new strategies and investments in the GEONETCast-Americas System broadcast.

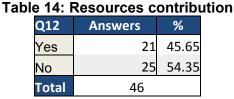
This result makes clear the need to improve training and demonstration about Goenetcast. Also, it is clear that the system need a tool to help the use of the data and integrate the provided information with geographical layers of specific data from the user.

## 5. DATA COLLABORATION AND RESOURCES CONTRIBUTION (Q11 and Q12)



Q11	Answers	%
Yes	37	80.43
No	9	19.57
Total	46	





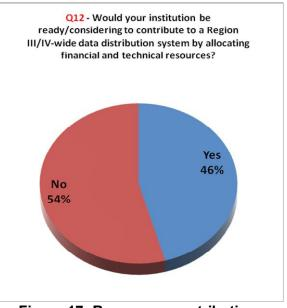


Figure 17: Resources contribution

The vast majority of institutions (80 %) are interested in distributing data and products to Region III and IV (e.g., using the GEONETCast-Americas System). The data range comprises meteorological products in general, lightning products, biomass maps, Data Collecting Platforms files, Oceanographic data, rainfall, NDVI, fog, among others.

A considerable part of the community (46%) would contribute to a Region III/IV-wide data distribution system by allocating financial and technical resources. The negative answers were mostly due to budget constraints and the lacking of technical resources.

## 6. STRATEGIES TO OPTIMIZE REGIONAL DATA DISTRIBUTION AND DISSEMINATION

- Broadcast the Data Requirements list products.
- Instruct the community about the Data Requirements table and its use.
- Develop a user friendly-application that will act as a bridge between data and applications.
- Stimulate the provision of data (upload) by users.
- Instruct the user community about the GEONETCast-Americas system, since approximately 25% of
  users do not know the system. Great part of the answers was from DVB-S users, so this number
  may be much higher.
  Clarify the Region on the GNC-A receiving station and its cost. Promote the expansion of the user
  community / network of receiving stations, using new communication strategies, new tools for use /
  handling of data, and new sources of investment.
- Provide training for use, installation and reception of data, giving technical support in the specification, acquisition, testing and installation of the equipment on site.
- Advertize and provide training to explain the needs to receive the new satellite generation.
- Provide infromations about each product, quality, how to read and employ.

For each new product, the following information should be provided:

Product detailed description (naming convention, format, average size, frequency, basic user, type, societal benefit areas, etc);

The algorithm to read and visualize the data;

Free training courses on the use of the products – using virtual lab;

When available, offer tools that allow data analysis and/or integration with geographical data; Data quality monthly evaluation;

Short Technical report discussing the data quality;

Short report describing the techniques employed to generate each data;

A letter from stakeholders and users describing the importance of the data.

## **APPENDIX A**

#### **INVITATION E-MAIL**

Dear Sir,

As members of the COORDINATION GROUP ON SATELLITE DATA REQUIREMENTS FOR RA III AND RA IV (Americas and the Caribbean), and in order to achieve a more structured and organized communication between users and satellite data providers from the community, please answer the attached questionnaire.

We also encourage you to distribute it to those seemed necessary.

This questionnaire is essential for a better understanding of your needs as a user and responsibilities as a data provider.

In addition to the questionnaire, find attached the table for the question No. 9, containing the set of requirements and needs of satellite data to fill as needed.

Find also the accompanying letter of recommendation from Dr. W. Zhang, Director of the WMO Space Programme (WMO)

and a copy of the file "WMO 2012 Survey on the Use of Satellite Data" (Research on the use of satellite data - WMO, 2012).

Please send the completed questionnaire and until February 24, 2014 to the e-mail (diego.souza@cptec.inpe.br).

Thanks in advance for your valuable contribution.

Regards,

Luiz A. T. Machado and Diego Souza

National Institute for Space Research - INPE / Brazil

#### **APPENDIX B**

#### WMO LETTER OF RECOMMENDATION



GENEVA, 27 January 2014

Subject: Region III and IV Satellite Data Users Survey

Annexes: Questionnaire in English, Spanish, and Portuguese

Dear Sir/Madam,

I am writing in support of the 2014 Satellite Data Users Survey carried out under the auspices of the WMO Coordination Group on Satellite Data User Requirements in Region III (South America) and Region IV (North and Central America, and the Caribbean). The Group has a very important function in providing an organized, structured dialogue between Regional users and providers of satellite data for weather, water, and climate applications.

Pursuing a Region-based satellite data dissemination approach and related capacity building can only be effective if the needs and challenges of users are known and well documented. This survey is critical for establishing this evidence; it complements and updates the results of a global survey undertaken by WMO in 2012.

To this end, I encourage you to widely distribute the attached questionnaire among satellite users in Region III and Region IV (see Annexes), to seek responses by 1 March 2014, and to provide a synthesis report to the CBS Expert Team on Satellite Utilization and Products (ET-SUP).

I look forward to the results of this important survey.

Yours faithfully,

(W. Zhang) Director, WMO Space Programme

To: Members of the Coordination Group on Satellite Data User Requirements in Region III and Region IV

## **APPENDIX C**

## **RAIII AND RAIV USER SURVEY**

#### On behalf of the Coordination Group on Satellite Data Requirements in Region III and Region IV Of the World Meteorological Organization

#### 1) Country and name of your organization:

#### 2) Type of your organization

[] National meteorological/hydrological service

- [] Other operational governmental agency
- [] Regional/international organization
- [] Research/academic institution
- [] Other

#### 3) A) You are currently using data from which satellites:

- []GOES-E []GOES-W []Meteosat-10 []METOP []CBERS []POES []Aqua/Terra []DMSP
- [] Cloudsat/Calipso [] FY-3[] METEOR-M[] NPP
- [] SPOT [] Oceansat [] GOSAT [] Landsat [] Aquarius/SAC-D
- [] SMOS [] SAR missions (Radarsat-2, TerraSAR-X, Cosmo-Skymed, TanDEM-X)
- [] Jason [] TRMM [] Megha-Tropiques [] HY [] COSMIC [] Other

#### B) You are planning to use data from which satellites:

```
[] GOES-R/S
[] JPSS [] METOP [] Sentinel-3 [] Sentinel-1 [] Sentinel-2
[] FY-3[] Landsat [] GCOM-W [] SMAP [] ADM-Aeolus [] GPM
[] Jason-CS [] Other
```

#### 4) What is your main use of satellite data?

Weather forecasts and warnings	[]
Climate predictions and assessments	[]
Hydrological forecasts, warnings and assessments	[]
Oceanography and marine meteorology	[]
Space weather applications	[]
Disaster mitigation and preparedness	[]
Land monitoring (e.g., for agriculture)	[]
Environmental assessments	[]
Socio-economic mapping	[]
Research and development	[]
Education and training	[]
Other (please specify)	[]

5)	Data timeliness: are you mostly using	
-	Near-real time data (timeliness 0-48 hours)	[]
	Historical data	[]
	Both are equally important to me	[]

6) A) How do you currently receive and access satellite data? Give details on the reception system (e.g., antenna) as appropriate.

System		Details
Direct readout (e.g., HRPT)	[]	
GTS point-to-point	[]	
Internet (ftp, http)	[]	
DVB-S/S2: GEONETCast-Americas	[]	
DVB-S/S2: EUMETCast-Americas	[]	
Other	[]	

#### B) How would you like to receive satellite data in the future?

System		Details
Direct readout (e.g., HRPT)	[]	
GTS point-to-point	[]	
Internet (ftp, http)	[]	
DVB-S/S2: GEONETCast-Americas	[]	
DVB-S/S2: EUMETCast-Americas	[]	
Other	[]	

## 7) Do you intend to buy direct readout stations for the next satellite generation?

Yes	[]
No	[]
Comments	

## 8) Are you aware of GEONETCast/EUMETCast?

Yes	[]
No	[]
Comments	

## 9) An initial set of satellite data requirements for RA III and RA IV has been developed; please comment, and add your requirements as necessary: <u>http://satelite.cptec.inpe.br/geonetcast/br/docs/RA-III-IV-Requirements-v20131106.xls</u>

#### 10) In what context is satellite data being used for in your service/institution?

Operations	[]
Research and Development	[]
Education	[]
Value-added services	[]
Other (pls specify)	

#### **APPENDIX C**

## 11) Would you like to distribute data and products to other users in Region III and Region IV (e.g., by upload on the GEONETCast-Americas system?

No	[]
Yes	[]
Give details	

12) Would your institution be ready/considering to contribute to a Region III/IV-wide data distribution system by allocating financial and technical resources?

No	[]
Yes	[]
Give details	

13) Please provide any other comments, questions or concerns regarding your use of satellite data:

## APPENDIX D ANSWERS IN DETAIL

ID #	1	
Country	Brazil	
Organization	FUNCEME	
Туре	Regional Organization	
Q3A - Current	ly uses data from?	
	Meteosat-10	
Q3B - Plannin	g to use data from?	
	N/A	
Q4 - Main use		
	forecasts and warnings	
-	l or Real-Time?	
	equally important to me	
Q6A - How do data?	Q6A - How do you currently receive data?	
-	DVB-S/S2: EUMETCast-Americas	
Q6B - How would you like to receive data?		
Direct readout (e.g., HRPT)		
DVB-S/S2: EUMETCast-Americas		
Q7- Direct Rea	adout, will you buy?	
Yes		
Q8 - Are you aware of GEONETCast?		
Yes		
Q10 - Context of data usage:		
Operations		
Research and Development		
Education		
Q11 - Would you distribute your data?		
	Yes Q12 - Would you contribute?	

ID #	2	
Country	Brazil	
Organization	INMET	
Туре	National meteorological/hydrological service	
Q3A - Current	Q3A - Currently uses data from?	
GOES-E		
Meteosat-10		
POES		
Aqua-Terra		
NPP		
Q3B - Plannin	g to use data from?	
GOES-R		
JPSS		
Q4 - Main use	of data?	
	casts and warnings	
	ctions and assessments	
	and marine meteorology	
-	ation and preparedness	
Land monitori	ng (e.g., for agriculture)	
Environmental assessments		
Research and	•	
	l or Real-Time?	
· ·	lly important to me	
	you currently receive data?	
Direct readout	t (e.g., HRPT)	
DVB-S/S2: EUMETCast-Americas		
Q6B - How would you like to receive data?		
Direct readout (e.g., HRPT)		
DVB-S/S2: GEONETCast-Americas		
DVB-S/S2: EUMETCast-Americas		
Q7- Direct Readout, will you buy?		
Yes		
Q8 - Are you aware of GEONETCast?		
Yes		
Q10 - Context of data usage:		
Operations		
Research and Development		
Q11 - Would you distribute your data?		
Yes		
Q12 - Would you contribute?		
Yes		

'ID #	3	
Country	Brazil	
Organization	LAPIS	
Туре	Research/academic institution	
Q3A - Current	ly uses data from?	
	Meteosat-10	
	Other	
Q3B - Plannin	g to use data from?	
	Other	
Q4 - Main use		
-	er forecasts and warnings	
	predictions and assessments	
	aphy and marine meteorology	
Disaster mitigation and preparedness		
Environmental assessments		
Education and training		
Q5 - Historical or Real-Time?		
Near-real time data (timeliness 0-48 hours)		
Q6A - How do you currently receive data? DVB-S/S2: EUMETCast-Americas		
Q6B - How would you like to receive data? DVB-S/S2: GEONETCast-Americas		
DVB-S/S2: EUMETCast-Americas		
Q7- Direct Readout, will you buy?		
Yes		
Q8 - Are you aware of GEONETCast?		
Yes		
Q10 - Context of data usage:		
Research and Development		
Education		
Q11 - Would	you distribute your data?	
	Yes	
Q12 - Would v	Q12 - Would you contribute?	
Yes		
105		

ID #	4	
Country	4 Brazil	
Organization	Brazilian Navy Hydrographic Centre	
Туре	National meteorological/hydrological service	
Q3A - Current	ly uses data from?	
	GOES-E	
	Meteosat-10	
	МЕТОР	
Q3B - Plannin	g to use data from?	
	METOP	
	Jason-CS	
	Other	
Q4 - Main use		
Weather forecasts and warnings		
Oceanography and marine meteorology		
Environmental assessments		
	earch and Development	
	l or Real-Time?	
	me data (timeliness 0-48 hours)	
Q6A - How do you currently receive data?		
	/S2: EUMETCast-Americas	
Q6B - How would you like to receive data?		
DVB-S/S2: EUMETCast-Americas		
Q7- Direct Readout, will you buy?		
Yes		
Q8 - Are you aware of GEONETCast? Yes		
Q10 - Context of data usage:		
Operations		
Research and Development		
Value-added services		
Q11 - Would you distribute your data?		
Yes		
Q12 - Would you contribute?		
No		

ID #	5	
Country	Brazil	
Organization	SIMEPAR	
Туре	Regional Organization	
Q3A - Current	ly uses data from?	
	GOES-W	
	Meteosat-10	
	POES	
	Aqua-Terra	
	Landsat	
	SAR Missions	
	TRMM	
Q3B - Plannin	g to use data from?	
GOES-R		
Sentinel-3		
Sentinel-1		
Sentinel-2		
Landsat SMAP		
Q4 - Main use		
Weather forecasts and warnings		
Climate predictions and assessments		
Hydrological forecast, warnings and assessments		
Oceanography and marine meteorology		
Disaster mitigation and preparedness		
Land monitoring (e.g., for agriculture)		
Environmental assessments		
Socio-economic mapping		
Research and Development		
Q5 - Historical or Real-Time?		
Both are equally important to me		
Q6A - How do	you currently receive data?	
C	irect readout (e.g., HRPT)	
	Internet (ftp,http)	
DVB-S/S2: EUMETCast-Americas		

Q6B - How would you like to receive data?	
Direct readout (e.g., HRPT)	
Internet (ftp,http)	
DVB-S/S2: EUMETCast-Americas	
Q7- Direct Readout, will you buy?	
Yes	
Q8 - Are you aware of GEONETCast?	
Yes	
Q10 - Context of data usage:	
Operations	
Research and Development	
Q11 - Would you distribute your data?	
Yes	
Q12 - Would you contribute?	
Yes	

ID #	6
Country	Brazil
Organization Type	Federal University of Lavras Research/academic institution
Q3A - Current	ly uses data from?
	Meteosat-10
	CBERS
	Aqua-Terra
	SPOT
	Landsat
	TRMM
	Other
Q3B - Plannin	g to use data from?
	METOP
	Landsat
	Other
Q4 - Main use	
	oring (e.g., for agriculture)
	rch and Development
	cation and training
Q5 - Historical or Real-Time?	
	Historical Data
	you currently receive data?
	iternet (ftp,http)
DVB-S/S2: EUMETCast-Americas	
Q6B - How would you like to receive data?	
Internet (ftp,http)	
Q7- Direct Readout, will you buy?	
No	
Q8 - Are you aware of GEONETCast?	
Yes	
Q10 - Context of data usage:	
Research and Development	
Education	
Q11 - Would you distribute your data?	
Yes	
Q12 - Would you contribute?	
Yes	
163	

ID #	7	
Country	Brazil	
Organization	CEFET	
Туре	Research/academic institution	
Q3A - Current	ly uses data from?	
	Meteosat-10	
Q3B - Plannin	g to use data from?	
	GOES-R	
	FY-3	
	GPM	
Q4 - Main use	of data?	
Edu	cation and training	
Q5 - Historica	l or Real-Time?	
Both are equally important to me		
Q6A - How do you currently receive data?		
DVB-S/S2: EUMETCast-Americas		
Q6B - How would you like to receive data?		
DVB-S/S2: GEONETCast-Americas)		
DVB-S/S2	2: EUMETCast-Americas	
Q7- Direct Readout, will you buy?		
No		
Q8 - Are you aware of GEONETCast?		
Yes		
Q10 - Context of data usage:		
Education		
Q11 - Would you distribute your data?		
Yes		
Q12 - Would you contribute?		
No		

ID #	8
Country	Brazil
Organization	University of São Paulo
Туре	Research/academic institution
Q3A - Current	ly using data from?
	GOES-E
	Aqua-Terra
	DMSP
	Cloudsat/Calipso
	TRMM
Q3B - Planing	to use data from?
	GOES-R
Q4 - Main use	
	edictions and assessments
Oceanography and marine meteorology	
Disaster mitigation and preparedness	
Research and Development	
Education and training	
Q5 - Historical or Real-Time? Both are equally important to me	
	you currently receive data?
Internet (ftp,http)	
Q6B - How would you like to receive data?	
Internet (ftp,http)	
Q7- Direct Readout, will you buy?	
No	
Q8 - Are you aware of GEONETCast?	
Yes	
Q10 - Context of data usage:	
Research and Development	
Education	
Q11 - Would you distribute your data?	
Yes	
Q12 - Would you contribute?	
No	

CountryBrazilOrganizationFederal University of Rio Grande do SulTypeResearch/academic institutionQ3A - Currently using data from?Q3A - Currently using data from?Meteosat-10CBERSAqua-TerraSPOTLandsatTRMMQ3B - Planing to use data from?METOPSentinel-3Sentinel-1Sentinel-1Sentinel-2LandsatQ4 - Main use of data?Research and developmentEducation and trainingQ5 - Historical or Real-Time?Both are equally important to meQ6A - How do you currently receive data?Internet (ftp,http)DVB-S/S2: GEONETCast-AmericasQ6B - How would you like to receive data?	
OrganizationGrande do SulTypeResearch/academic institutionQ3A - Currently using data from?Q3A - Currently using data from?Meteosat-10CBERSAqua-TerraSPOTLandsatTRMMQ3B - Planing to use data from?METOPSentinel-3Sentinel-1Sentinel-1Sentinel-2LandsatQ4 - Main use of data?Research and developmentEducation and trainingQ5 - Historical or Real-Time?Both are equally important to meQ6A - How do you currently receive data?Internet (ftp,http)DVB-S/S2: GEONETCast-Americas	
TypeinstitutionQ3A - Currently using data from?Meteosat-10CBERSAqua-TerraSPOTLandsatTRMMQ3B - Planing to use data from?METOPSentinel-3Sentinel-1Sentinel-1Sentinel-2LandsatQ4 - Main use of data?Research and developmentEducation and trainingQ5 - Historical or Real-Time?Both are equally important to meQ6A - How do you currently receive data?Internet (ftp,http)DVB-S/S2: GEONETCast-Americas	
Meteosat-10 CBERS Aqua-Terra SPOT Landsat TRMM Q3B - Planing to use data from? METOP Sentinel-3 Sentinel-1 Sentinel-1 Sentinel-2 Landsat Q4 - Main use of data? Research and development Education and training Q5 - Historical or Real-Time? Both are equally important to me Q6A - How do you currently receive data? Internet (ftp,http) DVB-S/S2: GEONETCast-Americas	
CBERS Aqua-Terra SPOT Landsat TRMM Q3B - Planing to use data from? Q3B - Planing to use data from? METOP Sentinel-3 Sentinel-1 Sentinel-1 Sentinel-2 Landsat Q4 - Main use of data? Research and development Education and training Q5 - Historical or Real-Time? Both are equally important to me Q6A - How do you currently receive data? Internet (ftp,http) DVB-S/S2: GEONETCast-Americas	
Aqua-Terra SPOT Landsat TRMM Q3B - Planing to use data from? METOP Sentinel-3 Sentinel-1 Sentinel-2 Landsat Q4 - Main use of data? Research and development Education and training Q5 - Historical or Real-Time? Both are equally important to me Q6A - How do you currently receive data? Internet (ftp,http) DVB-S/S2: GEONETCast-Americas	
SPOT Landsat TRMM Q3B - Planing to use data from? Q3B - Planing to use data from? METOP Sentinel-3 Sentinel-1 Sentinel-2 Landsat Q4 - Main use of data? Research and development Education and training Q5 - Historical or Real-Time? Both are equally important to me Q6A - How do you currently receive data? Internet (ftp,http) DVB-S/S2: GEONETCast-Americas	
Landsat TRMM Q3B - Planing to use data from? METOP Sentinel-3 Sentinel-1 Sentinel-2 Landsat Q4 - Main use of data? Research and development Education and training Q5 - Historical or Real-Time? Both are equally important to me Q6A - How do you currently receive data? Internet (ftp,http) DVB-S/S2: GEONETCast-Americas	
TRMM Q3B - Planing to use data from? METOP Sentinel-3 Sentinel-1 Sentinel-1 Sentinel-2 Landsat Q4 - Main use of data? Research and development Education and training Q5 - Historical or Real-Time? Both are equally important to me Q6A - How do you currently receive data? Internet (ftp,http) DVB-S/S2: GEONETCast-Americas	
Q3B - Planing to use data from? METOP Sentinel-3 Sentinel-1 Sentinel-2 Landsat Q4 - Main use of data? Research and development Education and training Q5 - Historical or Real-Time? Both are equally important to me Q6A - How do you currently receive data? Internet (ftp,http) DVB-S/S2: GEONETCast-Americas	
METOP Sentinel-3 Sentinel-1 Sentinel-2 Landsat Q4 - Main use of data? Research and development Education and training Q5 - Historical or Real-Time? Both are equally important to me Q6A - How do you currently receive data? Internet (ftp,http) DVB-S/S2: GEONETCast-Americas	
Sentinel-3 Sentinel-1 Sentinel-2 Landsat Q4 - Main use of data? Research and development Education and training Q5 - Historical or Real-Time? Both are equally important to me Q6A - How do you currently receive data? Internet (ftp,http) DVB-S/S2: GEONETCast-Americas	
Sentinel-1 Sentinel-2 Landsat Q4 - Main use of data? Research and development Education and training Q5 - Historical or Real-Time? Both are equally important to me Q6A - How do you currently receive data? Internet (ftp,http) DVB-S/S2: GEONETCast-Americas	
Sentinel-2 Landsat Q4 - Main use of data? Research and development Education and training Q5 - Historical or Real-Time? Both are equally important to me Q6A - How do you currently receive data? Internet (ftp,http) DVB-S/S2: GEONETCast-Americas	
Landsat Q4 - Main use of data? Research and development Education and training Q5 - Historical or Real-Time? Both are equally important to me Q6A - How do you currently receive data? Internet (ftp,http) DVB-S/S2: GEONETCast-Americas	
Q4 - Main use of data? Research and development Education and training Q5 - Historical or Real-Time? Both are equally important to me Q6A - How do you currently receive data? Internet (ftp,http) DVB-S/S2: GEONETCast-Americas	
Research and development Education and training Q5 - Historical or Real-Time? Both are equally important to me Q6A - How do you currently receive data? Internet (ftp,http) DVB-S/S2: GEONETCast-Americas	
Education and training Q5 - Historical or Real-Time? Both are equally important to me Q6A - How do you currently receive data? Internet (ftp,http) DVB-S/S2: GEONETCast-Americas	
Q5 - Historical or Real-Time? Both are equally important to me Q6A - How do you currently receive data? Internet (ftp,http) DVB-S/S2: GEONETCast-Americas	
Both are equally important to me Q6A - How do you currently receive data? Internet (ftp,http) DVB-S/S2: GEONETCast-Americas	
Q6A - How do you currently receive data? Internet (ftp,http) DVB-S/S2: GEONETCast-Americas	
Internet (ftp,http) DVB-S/S2: GEONETCast-Americas	
DVB-S/S2: GEONETCast-Americas	
Q6B - How would you like to receive data?	
Internet (ftp,http)	
DVB-S/S2: GEONETCast-Americas	
Q7- Direct Readout, will you buy?	
Yes	
Q8 - Are you aware of GEONETCast?	
Yes	
Q10 - Context of data usage:	
Research and Development	
Education	
Q11 - Would you distribute your data?	
Yes	
Q12 - Would you contribute?	
No	

ID #	10
Country	Brazil
Organization	SEMA
Туре	Regional Organization
Q3A - Current	ly uses data from?
	GOES-E
	Meteosat-10
	TRMM
Q3B - Plannin	g to use data from?
	N/A
Q4 - Main use of data?	
Weather forecasts and warnings	
Disaster mitigation and preparedness	
Q5 - Historical or Real-Time?	
Near-real time data (timeliness 0-48 hours)	
Q6A - How do you currently receive data?	
Internet (ftp,http)	
DVB-S/S2: EUMETCast-Americas	
Q6B - How would you like to receive data?	
Direct readout (e.g., HRPT) Q7- Direct Readout, will you buy?	
Q7- Direct Readout, will you buy? Yes	
Q8 - Are you aware of GEONETCast?	
Yes	
Q10 - Context of data usage:	
Operations	
Q11 - Would you distribute your data?	
No	
Q12 - Would you contribute?	
No	

ID #	11	
Country	Brazil	
Organization	Water and Climate Agency of Pernambuco	
Туре	Regional Organization	
Q3A - Current	ly uses data from?	
	GOES-E	
	Meteosat-10	
Q3B - Planing	to use data from?	
	Landsat	
Q4 - Main use		
-	ner forecasts and warnings	
	predictions and assessments	
	Disaster mitigation and preparedness	
Q5 - Historical or Real-Time?		
Near-real time data (timeliness 0-48 hours)		
Q6A - How do you currently receive data?		
Internet (ftp,http)		
DVB-S/S2: EUMETCast-Americas		
Q6B - How would you like to receive data?		
DVB-S/S2: EUMETCast-Americas		
Q7- Direct Readout, will you buy?		
Yes		
Q8 - Are you aware of GEONETCast?		
Yes		
Q10 - Context of data usage:		
Operations		
Q11 - Would you distribute your data?		
	Yes	
Q12 - Would you contribute?		
No		

CountryBrazilOrganizationRural Federal University of PernambucoTypeResearch/academic institutionQ3A - Current/ uses data from?Q3A - Current/ uses data from?Q3A - Current/ uses data from?GOES-WMETOPCBERSAqua-TerraLandsatOtherQ3B - Planning to use data from?Q3B - Planning to use data from?Q3B - Planning to use data from?Q3B - Planning to use data from?Q4 - Main use of data?OtherQ4 - Main use of data?Climate predictions and assessmentsHydrological forecast, warnings and assessmentsDisaster mitigation and preparednessLand monitoring (e.g., for agriculture)Environmental assessmentsSocio-economic mappingResearch and DevelopmentEducation and TrainingQ5 - Historical or Real-Time?Both are equally important to meQ6A - How do vou currently receive data?UNB-S/S2: EUMETCast-Americas	ID #	12
OrganizationPernambucoTypeResearch/academic institutionQ3A - Currently uses data from?Q3A - Currently uses data from?GOES-WGOES-WMETOPCBERSAqua-TerraLandsatOtherQ3B - Planning to use data from?Q3B - Planning to use data from?Q3B - Planning to use data from?Q3B - Planning to use data from?Q4 - Main use of data?OtherQ4 - Main use of data?Climate predictions and assessmentsHydrological forecast, warnings and assessmentsDisaster mitigation and preparednessLand monitoring (e.g., for agriculture)Environmental assessmentsSocio-economic mappingResearch and DevelopmentEducation and TrainingQ5 - Historical or Real-Time?Q6A - How do you currently receive data?Internet (ftp,http)	Country	Brazil
Q3A - Currently uses data from? GOES-W METOP CBERS Aqua-Terra Landsat Other Q3B - Planning to use data from? Q3B - Planning to use data from? Q3B - Planning to use data from? Q3B - Planning to use data from? Q4 - Main use of data? Other Q4 - Main use of data? Climate predictions and assessments Hydrological forecast, warnings and assessments Disaster mitigation and preparedness Land monitoring (e.g., for agriculture) Environmental assessments Socio-economic mapping Research and Development Education and Training Q5 - Historical or Real-Time? Both are equally important to me Q6A - How do you currently receive data? Internet (ftp,http)	Organization	
GOES-WMETOPCBERSAqua-TerraLandsatOtherQ3B - Planning to use data from?Q3B - Planning to use data from?Q3B - Planning to use data from?Q4 - Main use of data?OtherQ4 - Main use of data?Climate predictions and assessmentsHydrological forecast, warnings and assessmentsDisaster mitigation and preparednessLand monitoring (e.g., for agriculture)Environmental assessmentsSocio-economic mappingResearch and DevelopmentEducation and TrainingQ5 - Historical or Real-Time?Both are equally important to meQ6A - How do you currently receive data?Internet (ftp,http)	Туре	Research/academic institution
METOP CBERS Aqua-Terra Landsat Other Q3B - Planning to use data from? Q3B - Planning to use data from? Q3B - Planning to use data from? Q3B - Planning to use data from? Landsat Uandsat Landsat Jason-CS Other Q4 - Main use of data? Climate predictions and assessments Climate predictions and assessments Disaster mitigation and preparedness Disaster mitigation and preparedness Land monitoring (e.g., for agriculture) Environmental assessments Socio-economic mapping Research and Development Education and Training Q5 - Historical or Real-Time? Both are equally important to me Q6A - How do you currently receive data? Internet (ftp,http)	Q3A - Current	ly uses data from?
CBERS Aqua-Terra Landsat Other Q3B - Planning to use data from? Q3B - Planning to use data from? METOP Landsat Landsat Jason-CS Other Q4 - Main use of data? Climate predictions and assessments Climate predictions and assessments Hydrological forecast, warnings and assessments Disaster mitigation and preparedness Land monitoring (e.g., for agriculture) Environmental assessments Socio-economic mapping Research and Development Education and Training Q5 - Historical or Real-Time? Both are equally important to me Q6A - How do you currently receive data? Internet (ftp,http)		GOES-W
Aqua-TerraLandsatOtherQ3B - Planning to use data from?Q3B - Planning to use data from?Q3B - Planning to use data from?Q4 - Main use of data?OtherQ4 - Main use of data?Climate predictions and assessmentsHydrological forecast, warnings and assessmentsDisaster mitigation and preparednessLand monitoring (e.g., for agriculture)Environmental assessmentsSocio-economic mappingResearch and DevelopmentEducation and TrainingQ5 - Historical or Real-Time?Both are equally important to meQ6A - How do you currently receive data?Internet (ftp,http)	МЕТОР	
LandsatOtherQ3B - Planning to use data from?METOPLandsatJason-CSOtherQ4 - Main use of data?Climate predictions and assessmentsHydrological forecast, warnings and assessmentsDisaster mitigation and preparednessLand monitoring (e.g., for agriculture)Environmental assessmentsSocio-economic mappingResearch and DevelopmentEducation and TrainingQ5 - Historical or Real-Time?Both are equally important to meQ6A - How do you currently receive data?Internet (ftp,http)	CBERS	
OtherQ3B - Planning to use data from?METOPLandsatJason-CSOtherQ4 - Main use of data?Climate predictions and assessmentsHydrological forecast, warnings and assessmentsDisaster mitigation and preparednessLand monitoring (e.g., for agriculture)Environmental assessmentsSocio-economic mappingResearch and DevelopmentEducation and TrainingQ5 - Historical or Real-Time?Both are equally important to meQ6A - How do you currently receive data?Internet (ftp,http)		•
Q3B - Planning to use data from?METOPLandsatJason-CSOtherQ4 - Main use of data?Climate predictions and assessmentsHydrological forecast, warnings and assessmentsDisaster mitigation and preparednessLand monitoring (e.g., for agriculture)Environmental assessmentsSocio-economic mappingResearch and DevelopmentEducation and TrainingQ5 - Historical or Real-Time?Both are equally important to meQ6A - How do you currently receive data?Internet (ftp,http)	Landsat	
METOP Landsat Jason-CS Other Q4 - Main use of data? Climate predictions and assessments Hydrological forecast, warnings and assessments Disaster mitigation and preparedness Land monitoring (e.g., for agriculture) Environmental assessments Socio-economic mapping Research and Development Education and Training Q5 - Historical or Real-Time? Both are equally important to me Q6A - How do you currently receive data? Internet (ftp,http)		
Landsat Jason-CS Other Q4 - Main use of data? Climate predictions and assessments Hydrological forecast, warnings and assessments Disaster mitigation and preparedness Land monitoring (e.g., for agriculture) Environmental assessments Socio-economic mapping Research and Development Education and Training Q5 - Historical or Real-Time? Both are equally important to me Q6A - How do you currently receive data? Internet (ftp,http)	Q3B - Planning to use data from?	
Jason-CS Other Q4 - Main use of data? Climate predictions and assessments Hydrological forecast, warnings and assessments Disaster mitigation and preparedness Land monitoring (e.g., for agriculture) Environmental assessments Socio-economic mapping Research and Development Education and Training Q5 - Historical or Real-Time? Both are equally important to me Q6A - How do you currently receive data? Internet (ftp,http)		
OtherQ4 - Main use of data?Climate predictions and assessmentsHydrological forecast, warnings and assessmentsDisaster mitigation and preparednessLand monitoring (e.g., for agriculture)Environmental assessmentsSocio-economic mappingResearch and DevelopmentEducation and TrainingQ5 - Historical or Real-Time?Both are equally important to meQ6A - How do you currently receive data?Internet (ftp,http)		
Q4 - Main use of data?Climate predictions and assessmentsHydrological forecast, warnings and assessmentsDisaster mitigation and preparednessLand monitoring (e.g., for agriculture)Environmental assessmentsSocio-economic mappingResearch and DevelopmentEducation and TrainingQ5 - Historical or Real-Time?Both are equally important to meQ6A - How do you currently receive data?Internet (ftp,http)		
Climate predictions and assessments Hydrological forecast, warnings and assessments Disaster mitigation and preparedness Land monitoring (e.g., for agriculture) Environmental assessments Socio-economic mapping Research and Development Education and Training Q5 - Historical or Real-Time? Both are equally important to me Q6A - How do you currently receive data? Internet (ftp,http)		
Hydrological forecast, warnings and assessments Disaster mitigation and preparedness Land monitoring (e.g., for agriculture) Environmental assessments Socio-economic mapping Research and Development Education and Training Q5 - Historical or Real-Time? Both are equally important to me Q6A - How do you currently receive data? Internet (ftp,http)		
Disaster mitigation and preparedness Land monitoring (e.g., for agriculture) Environmental assessments Socio-economic mapping Research and Development Education and Training Q5 - Historical or Real-Time? Both are equally important to me Q6A - How do you currently receive data? Internet (ftp,http)		•
Land monitoring (e.g., for agriculture) Environmental assessments Socio-economic mapping Research and Development Education and Training Q5 - Historical or Real-Time? Both are equally important to me Q6A - How do you currently receive data? Internet (ftp,http)		
Environmental assessments Socio-economic mapping Research and Development Education and Training Q5 - Historical or Real-Time? Both are equally important to me Q6A - How do you currently receive data? Internet (ftp,http)		
Socio-economic mapping Research and Development Education and Training Q5 - Historical or Real-Time? Both are equally important to me Q6A - How do you currently receive data? Internet (ftp,http)		
Research and Development Education and Training Q5 - Historical or Real-Time? Both are equally important to me Q6A - How do you currently receive data? Internet (ftp,http)		
Education and Training Q5 - Historical or Real-Time? Both are equally important to me Q6A - How do you currently receive data? Internet (ftp,http)		
Q5 - Historical or Real-Time? Both are equally important to me Q6A - How do you currently receive data? Internet (ftp,http)		
Both are equally important to me Q6A - How do you currently receive data? Internet (ftp,http)		
Q6A - How do you currently receive data? Internet (ftp,http)		
Internet (ftp,http)		

Q6B - How would you like to receive data?	
Direct readout (e.g., HRPT)	
Internet (ftp,http)	
DVB-S/S2: EUMETCast-Americas	
Q7- Direct Readout, will you buy?	
Yes	
Q8 - Are you aware of GEONETCast?	
Yes	
Q10 - Context of data usage:	
Operations	
Research and Development	
Education	
Q11 - Would you distribute your data?	
Yes	
Q12 - Would you contribute?	
Yes	

ID #	13	
Country	Brazil	
Organization	LAMCE / COPPE / UFRJ	
Туре	Research/academic institution	
Q3A - Current	ly uses data from?	
	GOES-E	
	GOES-W	
Meteosat-10		
POES		
Aqua-Terra		
Jason		
TRMM		
Q3B - Planning to use data from?		
GOES-R		
МЕТОР		
SMAP		
	GPM	
Q4 - Main use		
	Weather forecasts and warnings	
Climate predictions and assessments		
Hydrological forecast, warnings and assessments		
Oceanography and marine meteorology Disaster mitigation and preparedness		
Research and Development		
Education and Training		
Q5 - Historical or Real-Time?		
Both are equally important to me		
Q6A - How do you currently receive data?		
Direct readout (e.g., HRPT)		
Internet (ftp,http)		
DVB-S/S2: EUMETCast-Americas		
DVB-S/S2: EUMETCast-Americas		

Q6B - How would you like to receive data?	
GTS point-to-point	
DVB-S/S2: GEONETCast-Americas	
Q7- Direct Readout, will you buy?	
Yes	
Q8 - Are you aware of GEONETCast?	
Yes	
Q10 - Context of data usage:	
Operations	
Research and Development	
Education	
Value-added services	
Q11 - Would you distribute your data?	
Yes	
Q12 - Would you contribute?	
Yes	

OrganizationFederal University of AcreTypeResearch/academic institutionQ3A - Currently uses data from?GOES-ECBERSAqua-TerraQ3B - Planning to use data from?GOES-RQ4 - Main use of data?Weather forecasts and warningsClimate predictions and assessmentsHydrological forecast, warnings and assessmentsDisaster mitigation and preparednessResearch and DevelopmentEducation and TrainingQ5 - Historical or Real-Time?Both are equally important to meQ6A - How do you currently receive data?Internet (ftp,http)DVB-S/S2: EUMETCast-AmericasQ6B - How would you like to receive data?Internet (ftp,http)DVB-S/S2: EUMETCast-AmericasQ7- Direct Readout, will you buy?YesQ8 - Are you aware of GEONETCast?Yes	ID #	14
Type Research/academic institution Q3A - Currently uses data from? GOES-E CBERS Aqua-Terra Q3B - Planning to use data from? GOES-R Q4 - Main use of data? Weather forecasts and warnings Climate predictions and assessments Hydrological forecast, warnings and assessments Disaster mitigation and preparedness Research and Development Education and Training Q5 - Historical or Real-Time? Both are equally important to me Q6A - How do you currently receive data? Internet (ftp,http) DVB-S/S2: EUMETCast-Americas Q6B - How would you like to receive data? Internet (ftp,http) DVB-S/S2: EUMETCast-Americas Q7- Direct Readout, will you buy? Yes Q8 - Are you aware of GEONETCast? Yes	Country	Brazil
Q3A - Currently uses data from? GOES-E CBERS Aqua-Terra Q3B - Planning to use data from? GOES-R Q4 - Main use of data? Weather forecasts and warnings Climate predictions and assessments Hydrological forecast, warnings and assessments Disaster mitigation and preparedness Research and Development Education and Training Q5 - Historical or Real-Time? Both are equally important to me Q6A - How do you currently receive data? Internet (ftp,http) DVB-S/S2: EUMETCast-Americas Q6B - How would you like to receive data? Internet (ftp,http) DVB-S/S2: EUMETCast-Americas Q7- Direct Readout, will you buy? Yes Q8 - Are you aware of GEONETCast? Yes Q10 - Context of data usage:	Organization	Federal University of Acre
GOES-E CBERS Aqua-Terra Q3B - Planning to use data from? GOES-R Q4 - Main use of data? Weather forecasts and warnings Climate predictions and assessments Hydrological forecast, warnings and assessments Disaster mitigation and preparedness Research and Development Education and Training Q5 - Historical or Real-Time? Both are equally important to me Q6A - How do you currently receive data? Internet (ftp,http) DVB-S/S2: EUMETCast-Americas Q6B - How would you like to receive data? Internet (ftp,http) DVB-S/S2: EUMETCast-Americas Q7- Direct Readout, will you buy? Yes Q8 - Are you aware of GEONETCast? Yes	Туре	Research/academic institution
CBERS Aqua-Terra Q3B - Planning to use data from? GOES-R Q4 - Main use of data? Weather forecasts and warnings Climate predictions and assessments Hydrological forecast, warnings and assessments Disaster mitigation and preparedness Research and Development Education and Training Q5 - Historical or Real-Time? Both are equally important to me Q6A - How do you currently receive data? Internet (ftp,http) DVB-S/S2: EUMETCast-Americas Q6B - How would you like to receive data? Internet (ftp,http) DVB-S/S2: EUMETCast-Americas Q7- Direct Readout, will you buy? Yes Q8 - Are you aware of GEONETCast? Yes	Q3A - Current	ly uses data from?
Aqua-TerraQ3B - Planning to use data from?GOES-RQ4 - Main use of data?Weather forecasts and warningsClimate predictions and assessmentsHydrological forecast, warnings and assessmentsDisaster mitigation and preparednessResearch and DevelopmentEducation and TrainingQ5 - Historical or Real-Time?Both are equally important to meQ6A - How do you currently receive data?Internet (ftp,http)DVB-S/S2: EUMETCast-AmericasQ6B - How would you like to receive data?Internet (ftp,http)DVB-S/S2: EUMETCast-AmericasQ7- Direct Readout, will you buy?YesQ8 - Are you aware of GEONETCast?YesQ10 - Context of data usage:		GOES-E
Q3B - Planning to use data from? GOES-R Q4 - Main use of data? Weather forecasts and warnings Climate predictions and assessments Hydrological forecast, warnings and assessments Disaster mitigation and preparedness Research and Development Education and Training Q5 - Historical or Real-Time? Both are equally important to me Q6A - How do you currently receive data? Internet (ftp,http) DVB-S/S2: EUMETCast-Americas Q6B - How would you like to receive data? Internet (ftp,http) DVB-S/S2: EUMETCast-Americas Q7- Direct Readout, will you buy? Yes Q8 - Are you aware of GEONETCast? Yes		CBERS
GOES-R Q4 - Main use of data? Weather forecasts and warnings Climate predictions and assessments Hydrological forecast, warnings and assessments Disaster mitigation and preparedness Research and Development Education and Training Q5 - Historical or Real-Time? Both are equally important to me Q6A - How do you currently receive data? Internet (ftp,http) DVB-S/S2: EUMETCast-Americas Q6B - How would you like to receive data? Internet (ftp,http) DVB-S/S2: EUMETCast-Americas Q7- Direct Readout, will you buy? Yes Q8 - Are you aware of GEONETCast? Yes		Aqua-Terra
Q4 - Main use of data? Weather forecasts and warnings Climate predictions and assessments Hydrological forecast, warnings and assessments Disaster mitigation and preparedness Research and Development Education and Training Q5 - Historical or Real-Time? Both are equally important to me Q6A - How do you currently receive data? Internet (ftp,http) DVB-S/S2: EUMETCast-Americas Q6B - How would you like to receive data? Internet (ftp,http) DVB-S/S2: EUMETCast-Americas Q7- Direct Readout, will you buy? Yes Q8 - Are you aware of GEONETCast? Yes Q10 - Context of data usage:	Q3B - Plannin	g to use data from?
Weather forecasts and warningsClimate predictions and assessmentsHydrological forecast, warnings and assessmentsDisaster mitigation and preparednessResearch and DevelopmentEducation and TrainingQ5 - Historical or Real-Time?Both are equally important to meQ6A - How do you currently receive data?Internet (ftp,http)DVB-S/S2: EUMETCast-AmericasQ6B - How would you like to receive data?Internet (ftp,http)DVB-S/S2: EUMETCast-AmericasQ7- Direct Readout, will you buy?YesQ8 - Are you aware of GEONETCast?YesQ10 - Context of data usage:		
Climate predictions and assessments Hydrological forecast, warnings and assessments Disaster mitigation and preparedness Research and Development Education and Training Q5 - Historical or Real-Time? Both are equally important to me Q6A - How do you currently receive data? Internet (ftp,http) DVB-S/S2: EUMETCast-Americas Q6B - How would you like to receive data? Internet (ftp,http) DVB-S/S2: EUMETCast-Americas Q7- Direct Readout, will you buy? Yes Q8 - Are you aware of GEONETCast? Yes Q10 - Context of data usage:		
Hydrological forecast, warnings and assessmentsDisaster mitigation and preparednessResearch and DevelopmentEducation and TrainingQ5 - Historical or Real-Time?Both are equally important to meQ6A - How do you currently receive data?Internet (ftp,http)DVB-S/S2: EUMETCast-AmericasQ6B - How would you like to receive data?Internet (ftp,http)DVB-S/S2: EUMETCast-AmericasQ7- Direct Readout, will you buy? YesQ8 - Are you aware of GEONETCast? YesQ10 - Context of data usage:		Ũ
assessments Disaster mitigation and preparedness Research and Development Education and Training Q5 - Historical or Real-Time? Both are equally important to me Q6A - How do you currently receive data? Internet (ftp,http) DVB-S/S2: EUMETCast-Americas Q6B - How would you like to receive data? Internet (ftp,http) DVB-S/S2: EUMETCast-Americas Q7- Direct Readout, will you buy? Yes Q8 - Are you aware of GEONETCast? Yes Q10 - Context of data usage:		
Disaster mitigation and preparedness Research and Development Education and Training Q5 - Historical or Real-Time? Both are equally important to me Q6A - How do you currently receive data? Internet (ftp,http) DVB-S/S2: EUMETCast-Americas Q6B - How would you like to receive data? Internet (ftp,http) DVB-S/S2: EUMETCast-Americas Q7- Direct Readout, will you buy? Yes Q8 - Are you aware of GEONETCast? Yes Q10 - Context of data usage:	Hydrold	
Research and DevelopmentEducation and TrainingQ5 - Historical or Real-Time?Both are equally important to meQ6A - How do you currently receive data?Internet (ftp,http)DVB-S/S2: EUMETCast-AmericasQ6B - How would you like to receive data?Internet (ftp,http)DVB-S/S2: EUMETCast-AmericasQ6B - How would you like to receive data?Internet (ftp,http)DVB-S/S2: EUMETCast-AmericasQ7- Direct Readout, will you buy?YesQ8 - Are you aware of GEONETCast?YesQ10 - Context of data usage:	Disaster	
Education and Training Q5 - Historical or Real-Time? Both are equally important to me Q6A - How do you currently receive data? Internet (ftp,http) DVB-S/S2: EUMETCast-Americas Q6B - How would you like to receive data? Internet (ftp,http) DVB-S/S2: EUMETCast-Americas Q7- Direct Readout, will you buy? Yes Q8 - Are you aware of GEONETCast? Yes Q10 - Context of data usage:		
Q5 - Historical or Real-Time? Both are equally important to me Q6A - How do you currently receive data? Internet (ftp,http) DVB-S/S2: EUMETCast-Americas Q6B - How would you like to receive data? Internet (ftp,http) DVB-S/S2: EUMETCast-Americas Q7- Direct Readout, will you buy? Yes Q8 - Are you aware of GEONETCast? Yes Q10 - Context of data usage:		•
Both are equally important to me Q6A - How do you currently receive data? Internet (ftp,http) DVB-S/S2: EUMETCast-Americas Q6B - How would you like to receive data? Internet (ftp,http) DVB-S/S2: EUMETCast-Americas Q7- Direct Readout, will you buy? Yes Q8 - Are you aware of GEONETCast? Yes Q10 - Context of data usage:	-	
Q6A - How do you currently receive data? Internet (ftp,http) DVB-S/S2: EUMETCast-Americas Q6B - How would you like to receive data? Internet (ftp,http) DVB-S/S2: EUMETCast-Americas Q7- Direct Readout, will you buy? Yes Q8 - Are you aware of GEONETCast? Yes Q10 - Context of data usage:		
Internet (ftp,http) DVB-S/S2: EUMETCast-Americas Q6B - How would you like to receive data? Internet (ftp,http) DVB-S/S2: EUMETCast-Americas Q7- Direct Readout, will you buy? Yes Q8 - Are you aware of GEONETCast? Yes Q10 - Context of data usage:		
Q6B - How would you like to receive data? Internet (ftp,http) DVB-S/S2: EUMETCast-Americas Q7- Direct Readout, will you buy? Yes Q8 - Are you aware of GEONETCast? Yes Q10 - Context of data usage:		
Internet (ftp,http) DVB-S/S2: EUMETCast-Americas Q7- Direct Readout, will you buy? Yes Q8 - Are you aware of GEONETCast? Yes Q10 - Context of data usage:	DVB-9	S/S2: EUMETCast-Americas
DVB-S/S2: EUMETCast-Americas Q7- Direct Readout, will you buy? Yes Q8 - Are you aware of GEONETCast? Yes Q10 - Context of data usage:	Q6B - How wo	ould you like to receive data?
Q7- Direct Readout, will you buy? Yes Q8 - Are you aware of GEONETCast? Yes Q10 - Context of data usage:		Internet (ftp,http)
Yes Q8 - Are you aware of GEONETCast? Yes Q10 - Context of data usage:		
Q8 - Are you aware of GEONETCast? Yes Q10 - Context of data usage:	Q7- Direct Readout, will you buy?	
Yes Q10 - Context of data usage:		
Q10 - Context of data usage:	Q8 - Are you aware of GEONETCast?	
	Yes	
Research and Development	Q10 - Context of data usage:	
	Research and Development	
Education		
Q11 - Would you distribute your data?		
Yes		
Q12 - Would you contribute?		
Yes		

ID #	15	
Country	Brazil	
Organization	Federal University of Campina Grande	
Туре	Research/academic institution	
Q3A - Current	ly uses data from?	
	Meteosat-10	
	Aqua-Terra	
	Landsat	
Q3B - Plannin	g to use data from?	
	Landsat	
Q4 - Main use		
	edictions and assessments	
	oring (e.g., for agriculture)	
Environmental assessments		
	l or Real-Time?	
Historical Data Q6A - How do you currently receive		
data?		
In	ternet (ftp,http)	
Q6B - How would you like to receive data?		
Internet (ftp,http)		
DVB-S/S2	: GEONETCast-Americas	
Q7- Direct Readout, will you buy?		
Yes		
Q8 - Are you aware of GEONETCast?		
Yes		
Q10 - Context of data usage:		
Research and Development		
Education		
Q11 - Would you distribute your data?		
No		
Q12 - Would y	ou contribute?	
	Yes	

ID #	16	
Country	Peru	
Organization	National Service of Meteorology and Hydrology	
Туре	National meteorological/hidrological service	
Q3A - Current	ly using data from?	
	Aqua-Terra	
	TRMM	
Q3B - Planing	to use data from?	
	GOES-R	
Q4 - Main use		
	predictions and assessments	
Hydrolo	gical forecast, warnings and	
	assessments	
Oceanography and marine meteorology		
Research and Development		
Education and Training		
	l or Real-Time?	
	re equally important to me	
	you currently receive data?	
Dir	ect readout (e.g., HRPT)	
	Internet (ftp,http)	
	ould you like to receive data?	
Direct readout (e.g., HRPT)		
	/S2: GEONETCast-Americas adout, will you buy?	
Q7- Direct Re		
Yes Q8 - Are you aware of GEONETCast?		
Q8 - Are you a		
Yes		
Q10 - Context of data usage:		
Operations		
Research and Development		
Value-added services		
Q11 - Would you distribute your data?		
Yes		
Q12 - Would	Q12 - Would you contribute?	
No		

ID #	17
Country	Brazil
Organization	State University of Norte Fluminense Darcy Ribeiro
Туре	Research/academic institution
Q3A - Current	ly uses data from?
GOES-E	
	GOES-W
Meteosat-10	
	МЕТОР
Aqua-Terra	
	Landsat
TRMM	
Q3B - Planning to use data from?	
GOES-R	
Landsat	
	Other
Q4 - Main use of data?	
	ather forecasts and warnings
Climate predictions and assessments	
Hydrological forecast, warnings and assessments	
Disaster mitigation and preparedness	
Land monitoring (e.g., for agriculture)	
Environmental assessments	
Research and Development	
Education and training	
Q5 - Historical or Real-Time?	
Near-real time data (timeliness 0-48 hours)	
Q6A - How do you currently receive data?	
Internet (ftp,http) DVB-S/S2: GEONETCast-Americas	
DVB-S/S2: EUMETCast-Americas	
Q6B - How would you like to receive data?	
Direct readout (e.g., HRPT)	
Q7- Direct Readout, will you buy?	
Yes	

Q8 - Are you aware of GEONETCast?	
Yes	
Q10 - Context of data usage:	
Operations	
Research and Development	
Education	
Q11 - Would you distribute your data?	
Yes	
Q12 - Would you contribute?	
Yes	

ID #	18	
Country	Argentina	
Organization	Naval Hydrographic Service - Oceanography Area - Romero	
Туре	Other operational gonvernmental agency	
Q3A - Current	ly uses data from?	
	Aqua-Terra	
	DMSP	
	Landsat	
	Aquarius-SAC-D	
SMOS		
	SAR Missions	
Jason		
Q3B - Planning to use data from?		
N/A		
Q4 - Main use of data?		
Oceanography and marine meteorology		
Research and Development Education and training		
	l or Real-Time?	
	e equally important to me	
	you currently receive data?	
	Internet (ftp,http)	
	Other	
Q6B - How wo	ould you like to receive data?	
	Other	
Q7- Direct Rea	adout, will you buy?	
No		
Q8 - Are you aware of GEONETCast?		
No		
Q10 - Context of data usage:		
Research and Development		
Education		
Q11 - Would you distribute your data?		
No		
Q12 - Would y	Q12 - Would you contribute?	
Yes		

ID #	19
Country	Argentina
Organization	Naval Hydrographic Service - Etala Other operational
Туре	gonvernmental agency
Q3A - Current	ly uses data from?
	METOP
	Oceansat
	Aquarius-SAC-D
	Jason
	Other
Q3B - Plannin	g to use data from?
	METOP
	Sentinel-3
	Sentinel-1
	Sentinel-2
	ADM-Aeolus
	Jason-CS
Q4 - Main use	of data?
Oceanogra	phy and marine meteorology
Rese	arch and Development
Q5 - Historical or Real-Time?	
Both are	e equally important to me
Both are	e equally important to me
Q6A - How do	you currently receive data?
	Internet (ftp,http)
Q6B - How wo	ould you like to receive data?
	GTS point-to-point
	Internet (ftp,http)
Q7- Direct Rea	adout, will you buy?
No	
Q8 - Are you aware of GEONETCast?	
Yes	
Q10 - Context of data usage:	
Research and Development	
Value-added services	
Q11 - Would you distribute your data?	
Yes	
Q12 - Would you contribute?	
No	
140	

ID #	20	ID	
Country	Argentina	Co	
Organization	Naval Hydrographic Service -		
Туре	Other operational gonvernmental agency	Ту	
Q3A - Current	tly uses data from?	Q	
	DMSP		
Q3B - Plannin	g to use data from?		
	Other	Q	
Q4 - Main use	e of data?		
Climate p	redictions and assessments	Q4	
Rese	arch and Development		
Q5 - Historica	l or Real-Time?		
Both ar	e equally important to me		
Q6A - How do	you currently receive data?		
	Internet (ftp,http)		
	ould you like to receive data?	Q	
	Internet (ftp,http)		
Q7- Direct Re	adout, will you buy?	Q	
	No		
Q8 - Are you	aware of GEONETCast?		
010 0 1	No	Q	
Q10 - Context	t of data usage:		
Dess	Operations	0	
	arch and Development you distribute your data?	Q	
		0	
012 Would	Yes you contribute?	Q	
	No	Q	
	INU	Q.	

	-		
ID #	21		
Country	Argentina		
Organization	Naval Hydrographic Service - HS		
Туре	Other operational gonvernmental agency		
Q3A - Current	ly uses data from?		
	Aquarius-SAC-D		
	SAR Missions		
Q3B - Plannin	g to use data from?		
	SMAP		
Q4 - Main use	of data?		
Hydrologica	al forecasts, warnings and assessments		
Land	monitoring (e.g., for agriculture)		
	Research and Development		
	Education and Training		
	Other		
Q5 - Historica	l or Real-Time?		
	th are equally important to me		
Q6A - How do you currently receive data?			
	Internet (ftp,http)		
	Other		
Q6B - How would you like to receive data?			
	Internet (ftp,http)		
Other			
Q7- Direct Readout, will you buy?			
No			
Q8 - Are you aware of GEONETCast?			
No			
Q10 - Context of data usage:			
Research and Development			
Education			
Q11 - Would you distribute your data?			
No			
Q12 - Would you contribute?			
	No		

ID #	22	<b>ID</b> #
Country	Argentina	Cour
Organization	Naval Hydrographic Service - Agro	Orga
Туре	National meteorological/hidrological service	Туре
Q3A - Current	ly uses data from?	Q3A
	GOES-W	
	Aqua-Terra	
	Other	
Q3B - Plannin	g to use data from?	Q3B
	N/A	
Q4 - Main use		
Weat	her Forecasts and Warnings	Q4 -
	e predictions and assessments	
	forecasts, warnings and assessments	Нус
-	raphy and marine meteorology	
	r mitigation and preparedness	
	onitoring (e.g., for agriculture)	
	vironmental assessments	
Re	esearch and development	
	Education and training	
	l or Real-Time?	Q5 -
	are equally important to me	064
Q6A - How do	you currently receive data?	Q6A
	Internet (ftp,http)	
Q6B - HOW WO	ould you like to receive data?	OCP
07 Direct D	Internet (ftp,http)	Q6B
Q7- Direct Re	adout, will you buy?	
	No	07.1
Q8 - Are you a	aware of GEONETCast?	Q7- I
	No	
Q10 - Context	of data usage:	Q8 -
	Operations	Q10
Education		
Value-added services		
Q11 - Would	you distribute your data?	
	Yes	
Q12 - Would	you contribute?	
	Yes	Q11

ID #	23		
Country	Argentina		
Organization	Naval Hydrographic Service - Tele		
Туре	National meteorological/hidrological service		
Q3A - Current	ly uses data from?		
	МЕТОР		
	POES		
	Aqua-Terra		
Q3B - Plannin	g to use data from?		
	JPSS		
04 Main	FY-3		
Q4 - Main use			
	e predictions and assessments		
	forecasts, warnings and assessments		
	graphy and marine meteorology		
	er mitigation and preparedness		
	nonitoring (e.g., for agriculture)		
	nvironmental assessments		
R	esearch and development		
05 11:12 12:1	Education and training		
	or Real-Time?		
	are equally important to me		
Q6A - How do	you currently receive data?		
	Direct Readout		
	Internet (ftp,http)		
Q6B - How wo	ould you like to receive data?		
	Direct Readout		
	Internet (ftp,http)		
Q7- Direct Readout, will you buy?			
Yes			
Q8 - Are you aware of GEONETCast?			
Yes			
Q10 - Context of data usage:			
Operations			
Research and development			
Education			
Value-added services			
Q11 - Would you distribute your data?			
Yes			
Q12 - Would you contribute?			
Yes			

ID #	24	ID #	25	
Country	Argentina	Country	Argentina	
Organization	Naval Hydrographic Service - Yanina	Organization	Faculty of Astronomy and Geophysics - UNLP	
Туре	National meteorology/hidrological service	Туре	Research/academic institution	
Q3A - Current	ly using data from?	Q3A - Current	ly using data from?	
	GOES-W		N/A	
	TRMM	Q3B - Planing	to use data from?	
Q3B - Planing	to use data from?		Other	
	GOES-R	Q4 - Main use	of data?	
	GPM	Res	earch and Development	
Q4 - Main use	e of data?	Education and Training		
R	esearch and development	Q5 - Historical or Real-Time?		
	Education and training	Both are equally important to me		
-	l or Real-Time?	Q6A - How do you currently receive data?		
	n are equally important to me	Dire	ect readout (e.g., HRPT)	
Q6A - How do	you currently receive data?	Internet (ftp,http)		
	Internet (ftp,http)	Q6B - How would you like to receive data?		
Q6B - How wo	ould you like to receive data?	N/A		
	N/A	Q7- Direct Readout, will you buy?		
Q7- Direct Rea	adout, will you buy?	No		
	Yes	Q8 - Are you aware of GEONETCast?		
Q8 - Are you a	aware of GEONETCast?	No		
Yes		Q10 - Context of data usage:		
Q10 - Context of data usage:		Research and Development		
Research and development		Education		
Q11 - Would y	you distribute your data?	Q11 - Would you distribute your data?		
	Yes		Yes	
Q12 - Would y	Q12 - Would you contribute?		Q12 - Would you contribute?	
	Yes		No	

ID #	26		
Country	Argentina		
Organization	National Geographical Institute		
Туре	Other operational governmental agency		
Q3A - Current	ly uses data from?		
	SPOT		
	Landsat		
	Aquarius-SAC-D		
	SAR Missions		
	Other		
Q3B - Plannin	g to use data from?		
	N/A		
Q4 - Main use			
	seach and Development		
E	ducation and Training		
Other			
Q5 - Historical or Real-Time? Historial data			
O6A - How do	you currently receive data?		
	Internet (ftp,http)		
Q6B - How wo	ould you like to receive data?		
	Internet (ftp,http)		
Q7- Direct Rea	adout, will you buy?		
	No		
Q8 - Are you a	aware of GEONETCast?		
	No		
Q10 - Context	of data usage:		
Operations			
Research and Development			
Education			
Other			
Q11 - Would you distribute your data?			
No			
Q12 - Would you contribute?			

No

ID # 27 Country Argentina **Department of Atmospheric** Organization Sciences and Oceans - FCEyN, UBA Туре **Research/academic institution** Q3A - Currently uses data from? GOES-E Q3B - Planning to use data from? GOES-R Q4 - Main use of data? Climate predictions and assessments Q5 - Historical or Real-Time? Both are equally important to me Q6A - How do you currently receive data? Internet (ftp, http) Q6B - How would you like to receive data? Internet (ftp, http) Q7- Direct Readout, will you buy? No Q8 - Are you aware of GEONETCast? No Q10 - Context of data usage: **Research and Development** Q11 - Would you distribute your data? Yes Q12 - Would you contribute? Yes

ID #	28	
Country	Argentina	
, Organization	CONAE - National Comission on Space Activities	
Туре	Other operational governmental agency	
Q3A - Current	ly uses data from?	
	METOP	
	CBERS	
	POES	
	Aqua-Terra	
	DMSP	
	NPP	
	SPOT	
	Landsat	
	Aquarius-SAC-D	
	SAR Missions	
	Other	
Q3B - Planning to use data from?		
GOES-R		
Sentinel-3		
	SMAP	
	Other	
Q4 - Main use		
	phy and marine meteorology	
Disaster n	nitigation and preparedness	
	Land monitoring	
Environmental assessments		
	io-economic mapping	
	arch and Development	
Education and Training		
Q5 - Historical or Real-Time?		
Both are equally important to me		
Q6A - How do you currently receive data?		
N/A		
Q6B - How would you like to receive data?		
Direct readout (e.g., HRPT)		
Internet (ftp,http)		
Q7- Direct Readout, will you buy?		
Yes		

Q8 - Are you aware of GEONETCast?		
Yes		
Q10 - Context of data usage:		
Operations		
Research and Development		
Education		
Value-added services		
Q11 - Would you distribute your data?		
Yes		
Q12 - Would you contribute?		
No		

ID #	29	
Country	Argentina	
	Institute of Geology and	
Organization	Mineral Resources - Geological	
	and Mining Service	
	Other operational	
Туре	governmental agency	
Q3A - Current	ly uses data from?	
	CBERS	
	SPOT	
	Landsat	
	SAR Missions	
O2P Dianain	Other g to use data from?	
Q3B - Plannin	g to use data from? Landsat	
Q4 - Main use	Other	
Disaster	mitigation and preparedness Land monitoring	
Envi	ronmental assessments	
	cio-economic mapping	
	ducation and Training	
Other		
Q5 - Historica	l or Real-Time?	
	re equally important to me	
	you currently receive data?	
	Internet (ftp,http)	
Q6B - How wo	ould you like to receive data?	
	Internet (ftp,http)	
Q7- Direct Rea	adout, will you buy?	
Νο		
Q8 - Are you aware of GEONETCast?		
No		
Q10 - Context of data usage:		
Operations		
Research and Development		
Education		
Q11 - Would you distribute your data?		
Yes		
Q12 - Would you contribute?		
Yes		

ID #	30		
Country	Argentina		
Organization	Naval Hydrographic Service - Glaciology		
Туре	Other operational governmental agency		
Q3A - Current	ly uses data from?		
	GOES-E		
	GOES-W		
	Aqua-Terra		
	DMSP		
	SPOT		
	Landsat		
	Aquarius-SAC-D		
	SAR Missions		
	Other		
Q3B - Plannin	g to use data from?		
	GOES-R		
	Sentinel-2		
	Landsat		
	Other		
Q4 - Main use			
Weather forecasts and warnings			
	predictions and assessments gical forecasts, warnings and		
Tiyarolo	assessments		
Oceanogr	raphy and marine meteorology		
Disaster mitigation and preparedness			
Research and Development			
Education and Training			
	l or Real-Time?		
Both a	are equally important to me		
Q6A - How do you currently receive data?			
Internet (ftp,http)			
Q6B - How would you like to receive data?			
Internet (ftp,http)			
Q7- Direct Readout, will you buy?			
No			
Q8 - Are you aware of GEONETCast?			
Yes			

Q10 - Context of data usage:		
Operations		
Research and Development		
Education		
Q11 - Would you distribute your data?		
No		
Q12 - Would you contribute?		
No		

ID #	31	ID #	32	
Country	Chile	Country	Uruguay	
Organization	Meteorological Directorate of Chile	Organization	Uruguayan Institute of Meteorology	
Туре	National meteorological/hidrological service	Туре	Research/aademic institution	
Q3A - Current	tly uses data from?	Q3A - Current	ly uses data from?	
	GOES-E		GOES-E	
	GOES-W		GOES-W	
	Aqua-Terra		Meteosat-10	
Q3B - Plannin	g to use data from?		POES	
	GOES-R		Aqua-Terra	
Q4 - Main use	e of data?	Q3B - Plannin	g to use data from?	
	her forecasts and warnings		GOES-R	
Climate	predictions and assessments	Q4 - Main use		
Disaster	mitigation and preparedness		Weather forecasts and warnings	
	Land monitoring		Disaster mitigation and preparedness	
	search and Development	· · ·	Q5 - Historical or Real-Time?	
	Education and Training		Both are equally important to me	
	l or Real-Time?	Q6A - How do	Q6A - How do you currently receive data?	
	are equally important to me		Internet (ftp,http)	
	you currently receive data?		Q6B - How would you like to receive data?	
	rect readout (e.g., HRPT)	Dire	Direct readout (e.g., HRPT)	
	ould you like to receive data?		GTS point-to-point	
Dir	rect readout (e.g., HRPT)		Internet (ftp,http)	
07 Divert De	Internet (ftp,http)		DVB-S/S2: GEONETCast-Americas	
Q7- Direct Rea	adout, will you buy?		DVB-S/S2: EUMETCast-Americas	
00 4 10 1001		Q7- Direct Re	Q7- Direct Readout, will you buy?	
Q8 - Are you a	aware of GEONETCast? Yes		Yes	
010 Contout		Q8 - Are you a	Q8 - Are you aware of GEONETCast?	
Q10 - Context	t of data usage:	O10 Contout	Yes	
Dec	Operations	Q10 - Context	Q10 - Context of data usage:	
Res	search and Development	Dee	Operations	
Education			Research and Development	
Q11 - Would you distribute your data?			Q11 - Would you distribute your data?	
Yes		012 11/2	Yes	
Q12 - Would you contribute?		Q12 - Would	Q12 - Would you contribute?	
No			Yes	

ID #	32
Country	Uruguay
Organization	Uruguayan Institute of Meteorology
Туре	Research/aademic institution
Q3A - Current	ly uses data from?
	GOES-E
	GOES-W
	Meteosat-10
	POES
Aqua-Terra	
Q3B - Plannin	g to use data from?
	GOES-R
Q4 - Main use of data?	
-	ner forecasts and warnings
	mitigation and preparedness
	l or Real-Time?
	re equally important to me
Q6A - How do	you currently receive data?
Internet (ftp,http)	
	ould you like to receive data?
Dire	ect readout (e.g., HRPT)
	GTS point-to-point
	Internet (ftp,http)
	/S2: GEONETCast-Americas
	/S2: EUMETCast-Americas
Q7- Direct Readout, will you buy?	
	Yes
Q8 - Are you a	aware of GEONETCast?
Yes	
Q10 - Context of data usage:	
Operations	
Research and Development	
Q11 - Would you distribute your data?	
Yes	
Q12 - Would you contribute?	
Yes	

D #	33	
Country	Argentina	
Organization	Faculty of Agronomy - University of Buenos Aires	
Туре	Research/academic institution	
Q3A - Current	ly uses data from?	
	TRMM	
Q3B - Plannin	g to use data from?	
	GOES-R	
Q4 - Main use		
Land monitoring		
	search and Development	
	Education and Training	
	l or Real-Time?	
	time data (timeliness 0-48 hours)	
Q6A - How do	you currently receive data?	
Internet (ftp,http)		
Q6B - How would you like to receive data?		
	Internet (ftp,http)	
	S/S2: GEONETCast-Americas	
Q7- Direct Rea	adout, will you buy?	
00 1 10 10 10 10		
Q8 - Are you a	aware of GEONETCast?	
Yes		
Q10 - Context of data usage:		
Operations		
Research and Development		
Education		
Q11 - Would you distribute your data?		
Yes		
Q12 - Would you contribute?		
Yes		

ID #	34	
Country	Costa Rica	
Organization	National Meteorological Institute	
Туре	National meteorological/hidrological service	
Q3A - Current	ly uses data from?	
	Aqua-Terra	
	TRMM	
Q3B - Plannin	g to use data from?	
	GOES-R	
Q4 - Main use		
	ather forecasts and warnings	
	te predictions and assessments	
	er mitigation and preparedness	
	nvironmental assessments	
R	esearch and Development	
	Education and Training	
	l or Real-Time?	
	n are equally important to me	
	you currently receive data?	
L	Direct readout (e.g., HRPT)	
	GTS point-to-point	
	Internet (ftp,http)	
	-S/S2: GEONETCast-Americas	
	ould you like to receive data?	
L	Direct readout (e.g., HRPT)	
	GTS point-to-point	
	Internet (ftp,http)	
	-S/S2: GEONETCast-Americas	
Q7- Direct Readout, will you buy?		
Yes		
Q8 - Are you a	aware of GEONETCast?	
	Yes	
Q10 - Context	Q10 - Context of data usage:	
	Operations	
R	esearch and Development	
Education		
Q11 - Would you distribute your data?		
Yes		
Q12 - Would you contribute?		
Yes		

ID #	35	
Country	Aruba	
Organization	N/A	
Туре	Research/academic institution	
Q3A - Current	ly uses data from?	
	GOES-E	
	GOES-W	
	Meteosat-10	
	TRMM	
Q3B - Planning	g to use data from?	
	GOES-R	
Q4 - Main use		
	ner forecasts and warnings	
	predictions and assessments	
Hydrolo	gical forecasts, warnings and	
	assessments	
	aphy and marine meteorology	
Space weather applications		
Disaster	mitigation and preparedness	
	Land monitoring	
	cio-economic mapping	
-	earch and Development	
	ducation and Training	
	or Real-Time?	
	re equally important to me	
	you currently receive data?	
Dir	ect readout (e.g., HRPT)	
Internet (ftp,http)		
	ould you like to receive data?	
	ect readout (e.g., HRPT)	
DVB-S/S2: GEONETCast-Americas		
Q7- Direct Readout, will you buy?		
No		
Q8 - Are you a	ware of GEONETCast?	
	Yes	
Q10 - Context of data usage:		
	Operations	
Research and Development		
	Education	

Q11 - Would you distribute your data?	
Yes	
Q12 - Would you contribute?	
Yes	

ID #	36	
Country	Barbados	
Organization	Barbados Meteorological Services	
Туре	National meteorological/hidrological service	
Q3A - Current	ly uses data from?	
	GOES-E	
	FY-3	
	TRMM	
Q3B - Plannin	g to use data from?	
	GOES-R	
Q4 - Main use	e of data?	
Weath	er forecasts and warnings	
Disaster r	nitigation and preparedness	
Q5 - Historica	l or Real-Time?	
Near-real time data (timeliness 0-48 hours)		
Q6A - How do you currently receive data?		
Direct readout (e.g., HRPT)		
Q6B - How we	ould you like to receive data?	
	ct readout (e.g., HRPT)	
Q7- Direct Re	adout, will you buy?	
	No	
Q8 - Are you aware of GEONETCast?		
Yes		
Q10 - Context	: of data usage:	
Operations		
Research and Development		
Education		
Q11 - Would you distribute your data?		
No		
Q12 - Would you contribute?		
	No	

ID #	37	
Country	Trinidad and Tobago	
-	N/A	
Туре	National meteorological/hidrological service	
Q3A - Current	ly uses data from?	
	GOES-E	
	Aqua-Terra	
	TRMM	
Q3B - Plannin	g to use data from?	
	GOES-R	
	Other	
Q4 - Main use		
	ather forecasts and warnings	
	te predictions and assessments	
	er mitigation and preparedness	
E	invironmental assessments	
	Education and Training	
	l or Real-Time?	
	h are equally important to me	
	you currently receive data?	
I	Direct readout (e.g., HRPT)	
	Internet (ftp,http)	
	buld you like to receive data?	
	B-S/S2: GEONETCast-Americas	
	Q7- Direct Readout, will you buy? Yes	
08 - Are vou a	aware of GEONETCast?	
	Yes	
Q10 - Context of data usage:		
Operations		
Q11 - Would you distribute your data?		
Yes		
Q12 - Would you contribute?		
No		

ID #	38
Country	Colombia
Organization	IDEAM - Soil and Land Group
Туре	National meteorological/hidrological service
Q3A - Current	ly using data from?
	Aqua-Terra
	SPOT
	Landsat
	TRMM
	Other
Q3B - Plannin	g to use data from?
	Sentinel-3
	Sentinel-1
	Sentinel-2
	Landsat
	Other
Q4 - Main use	
	Land monitoring
Environmental assessments	
	arch and Development I or Real-Time?
	e equally important to me
	you currently receive data?
	Internet (ftp,http)
	ould you like to receive data?
	ct readout (e.g., HRPT)
	adout, will you buy?
C Birece nee	No
Q8 - Are you aware of GEONETCast?	
	No
Q10 - Context of data usage:	
Operations	
Research and Development	
	alue-added services
Q11 - Would you distribute your data?	
Yes	
Q12 - Would you contribute?	
No	
INU	

ID #	39	
Country	Colombia	
Organization	IDEAM - Hydrology Subdivision	
Туре	National meteorological/hidrological service	
Q3A - Current	ly using data from?	
	SPOT	
	Landsat	
Q3B - Planning	g to use data from?	
	Sentinel-3	
Sentinel-1		
	Sentinel-2	
	Landsat	
	Other	
Q4 - Main use		
	orecasts, warnings and assessments	
-	vironmental assessments	
	search and Development	
	l or Real-Time?	
	are equally important to me	
Q6A - How do	you currently receive data?	
	Internet (ftp,http)	
	ould you like to receive data?	
	rect readout (e.g., HRPT)	
Q7- Direct Rea	adout, will you buy?	
	No	
Q8 - Are you a	ware of GEONETCast?	
	Yes	
Q10 - Context of data usage:		
Operations		
Research and Development		
Value-added services		
Q11 - Would you distribute your data?		
Yes		
Q12 - Would you contribute?		
No		

ID #	40	
Country	Colombia	
Organization	IDEAM - Forest Monitoring	
Туре	National meteorological/hidrological service	
Q3A - Current	ly uses data from?	
	CBERS	
	Aqua-Terra	
	SPOT	
	Landsat	
	SAR Missions	
	TRMM	
	Other	
Q3B - Plannin	g to use data from?	
	Sentinel-3	
	Sentinel-1	
	Sentinel-2	
	Landsat	
	Other	
Q4 - Main use		
	Land monitoring	
	ironmental assessments	
	earch and Development	
	l or Real-Time?	
	re equally important to me	
Q6A - How do	you currently receive data?	
	Internet (ftp,http)	
	ould you like to receive data?	
	ect readout (e.g., HRPT)	
Q7- Direct Rea	adout, will you buy?	
<u></u>	No	
Q8 - Are you a	aware of GEONETCast?	
Yes		
Q10 - Context of data usage:		
_	Operations	
	earch and Development	
	Value-added services	
Q11 - Would you distribute your data?		
	Yes	
Q12 - Would you contribute?		
No		

ID #	41
Country	Colombia
Organization	IDEAM - Forecasts & Alerts
Туре	National meteorological/hidrological service
Q3A - Current	ly uses data from?
	GOES-E
	GOES-W
Q3B - Plannin	g to use data from?
	GOES-R
Q4 - Main use	
	ther forecasts and warnings
	e predictions and assessments
	forecasts, warnings and assessments
	graphy and marine meteorology
	esearch and Development
Q5 - Historical or Real-Time?	
	time data (timeliness 0-48 hours)
	you currently receive data?
	irect readout (e.g., HRPT)
	buld you like to receive data?
	irect readout (e.g., HRPT) adout, will you buy?
Q7-Direct Rea	
Yes Q8 - Are you aware of GEONETCast?	
QO - Ale you a	Yes
010 - Context	of data usage:
Q10 - COMEX	Operations
R	esearch and Development
	you distribute your data?
Yes	
Q12 - Would you contribute?	
No	
	NU

ID #	42
Country	Argentina
Organization	National Meteorological Service - G. Pujol
Туре	National meteorological/hidrological service
Q3A - Currentl	y uses data from?
	GOES-E
	POES
	Aqua-Terra
	Cloudsat/Calipso
	NPP
	Landsat
	Aquarius-SAC-D
	TRMM
Q3B - Planning	g to use data from?
	GOES-R
	METOP
	Landsat
	GCOM-W
Q4 - Main use	
	search and Development
Q5 - Historical	
	are equally important to me
	you currently receive data?
	rect readout (e.g., HRPT)
	Internet (ftp,http)
QOB - HOW WO	uld you like to receive data?
ם/ום	Internet (ftp,http)
-	S/S2: GEONETCast-Americas
	S/S2: EUMETCast-Americas
Q7- Direct Rea	dout, will you buy?
09 4	
Q8 - Are you aware of GEONETCast?	
Yes	
Q10 - Context of data usage:	
Operations	
Research and Development	
Education	
Q11 - Would you distribute your data?	
Yes	
Q12 - Would you contribute?	
No	

ID #	43	
Country	Canada	
Organization	Environment Canada	
Туре	National meteorological/hidrological service	
Q3A - Current	ly uses data from?	
	МЕТОР	
	DMSP	
Q3B - Plannin	g to use data from?	
	METOP	
	GCOM-W	
	SMAP	
Q4 - Main use		
	ther forecasts and warnings	
Oceanog	graphy and marine meteorology	
OF Historias	Other	
	l or Real-Time? time data (timeliness 0-48 hours)	
	you currently receive data?	
	Internet (ftp,http)	
	Other	
Q6B - How wo	ould you like to receive data?	
	Other	
Q7- Direct Rea	adout, will you buy?	
	No	
Q8 - Are you a	Q8 - Are you aware of GEONETCast?	
	No	
Q10 - Context	of data usage:	
Operations		
Re	esearch and Development	
Q11		
	No	
Q12		
No		

ID #	44
Country	Canada
Organization	Meteorological Service of Canada (Environment Canada)
Туре	National meteorological/hidrological service
Q3A - Current	ly uses data from?
	GOES-E
	GOES-W
Meteosat-10	
МЕТОР	
POES	
	Aqua-Terra
	SAR-Missions
O2P Diannin	COSMIC g to use data from?
QSD - Plannin	GOES-R
	JPSS
	Sentinel-3
	Sentinel-1
Sentinel-2	
	FY-3
	GCOM-W
	SMAP
	GPM
Q4 - Main use	e of data?
Weat	her forecasts and warnings
	predictions and assessments
Hydrold	ogical forecasts, warnings and
assessments	
Oceanography and marine meteorology	
Q5 - Historical or Real-Time?	
Near-real time data (timeliness 0-48 hours) Q6A - How do you currently receive data?	
Direct readout (e.g., HRPT)	
GTS point-to-point	
Internet (ftp,http)	
incence (np,incp)	

Direct readout (e.g., HRPT)
GTS point-to-point
Internet (ftp,http)
DVB-S/S2: GEONETCast-Americas
DVB-S/S2: EUMETCast-Americas
Q7- Direct Readout, will you buy?
Yes
Q8 - Are you aware of GEONETCast?
Yes
Q10 - Context of data usage:
Operations
Research and Development
Q11 - Would you distribute your data?
Yes
Q12 - Would you contribute?
Yes

ID #	45
Country	Ecuador
Organization	National Institute of Meteorology and Hydrology
Туре	National meteorological/hidrological service
Q3A - Current	ly uses data from?
	GOES-E
Q3B - Plannin	g to use data from?
	GOES-R
Q4 - Main use	
	her forecasts and warnings
	predictions and assessments
-	ace weather applications
	mitigation and preparedness
	onitoring (e.g. for agriculture)
-	vironmental assessments
	search and Development
	ducation and Training I or Real-Time?
-	are equally important to me
	you currently receive data?
	rect readout (e.g., HRPT)
Di	Internet (ftp,http)
O6B - How we	ould you like to receive data?
	ect readout (e.g., HRPT)
	GTS point-to-point
DVB-	S/S2: EUMETCast-Americas
	adout, will you buy?
	Yes
Q8 - Are you a	aware of GEONETCast?
	No
Q10 - Context of data usage:	
	Operations
Res	search and Development
Education	
Value-added services	
Q11 - Would you distribute your data?	
Yes	
Q12 - Would you contribute?	
	No

ID #	46	
Country	Argentina	
Organization	National Meteorological Service - Division for Atmospheric Monitoring using Remote Sensors	
Туре	National meteorological/hidrological service	
Q3A - Current	ly uses data from?	
	GOES-E	
	Meteosat-10	
	POES	
	Aqua-Terra	
Q3B - Planning	g to use data from?	
	GOES-R	
Q4 - Main use		
Wea	ather forecasts and warnings	
	Other	
	l or Real-Time? time data (timeliness 0-48 hours)	
	you currently receive data?	
	Direct readout (e.g., HRPT)	
	Internet (ftp,http)	
Q6B - How wo	ould you like to receive data?	
	Direct readout (e.g., HRPT)	
	-S/S2: GEONETCast-Americas	
DVE	3-S/S2: EUMETCast-Americas	
Q7- Direct Rea	adout, will you buy?	
Yes		
Q8 - Are you a	Q8 - Are you aware of GEONETCast?	
Yes		
Q10 - Context of data usage:		
Operations		
Value-added services		
Q11 - Would you distribute your data?		
Yes		
Q12 - Would you contribute?		
No		

#### ADDITIONAL COMMENTARIES FROM USERS

**Note:** Please, check the institutions ID's in the previous appendix

<u>Question 6A:</u> How do you currently receive and access satellite data? Give details on the reception system (e.g., antenna) as appropriate.

Q6A - Institution ID / Comments
<b>#5</b> - GOES and POES reveiving stations / Data search
in websites from
NOAA, NCEP, NASA, JAXA and ESA
<b>#9</b> - We receive data with the GNC antenna, but we
do not know how to open the data
<b>#16</b> - GVAR for GOES-E / TRMM
<b>#18</b> - Agreement with CONAE
#19 - Geoportals
<b>#21</b> - Provided from CONAE
<b>#24</b> - High resolution polar receiving station. Quorum
comunication. / Rapid response system
<b>#25</b> - Permanent GNSS (LPGS) station and our own
equipment
<b>#26</b> - CONAE services and ESRI Imagery
#28 - Córdoba Earth Station
<b>#29</b> - from: Japan Space Systems; CONAE; USGS;
INPE; others.
#32 - Antenna
#34 - GVAR antenna/Metlab 2/http, ftp/Antennas
(direct
#42 - Cordoba earth station from CONAE / NASA y
NOAA
<b>#43</b> - Don't know
#46 - GVAR System

#### Question 6B: How would you like to receive satellite data in the future?

Q6B - Institution ID / Comments
#6 - The University do not have the necessary
structure (human resources) to receive data and
maintain a satellite data receiving system.
<b>#18</b> - As before
<b>#21</b> - Provided from CONAE
<b>#23</b> - JPSS system
<b>#28</b> - Improving existing links
#43 - Don't know

## Question 7: Do you intend to buy direct readout stations for the next satellite generation?

Q7 - Institution ID / Comments
<b>#1</b> - Maybe, if we have budget for this
<b>#5</b> - We are in the process of gathering information and
quotations from suppliers for future acquisition of a
GOES-R receiving station.
#23 - Bidding in process
<b>#24</b> - This issue is being considered in the operational
area of the institution
<b>#34</b> - GOES R reception system
<b>#35</b> - No, we have a gvar receiver already
<b>#41</b> - But depending the budget available
#43 - Don't know
<b>#44</b> - Intend to buy for GOES-R. Already capable for
next gen polar (x-band)

## Question 8: Are you aware of GEONETCast/EUMETCast?

Q8 - Institution ID / Comments
# 3 -
http://www.lapismet.com/index.php?option=com_content&view=article&id=24&Itemid=3
8
<b>#8</b> - Yes, but we never used
<b>#9</b> - We receive data with the GNC antenna, but we do not know how to open the data
<b>#14</b> - We own the key and license for use
<b>#23</b> - Yes, in the 2013 virtual course
#28 - Partially
<b>#31</b> - Limited coverage for our country
<b>#34</b> - We have 2 antennas in use
<b>#35</b> - Should have all the feed of noaaport !
<b>#41</b> - In general, we would like know more details
<b>#45</b> - This information is better known by former staff, who are few.

# <u>Question 11:</u> Would you like to distribute data and products to other users in Region III and Region IV (e.g., by upload on the GEONETCast-Americas system?

Q11 - Institution ID / Comments
<b># 1</b> - Products for Meteorology Centers of the Brazilian
Northeast, for example.
<b>#5</b> - We could provide satellite products for users of the
Southern Cone
<b>#6</b> - We do not have human resources or support from
the University to make a commitment of this magnitude.
<b>#8</b> - Lightning over South America
<b>#9</b> - Yes, when operative, we can distribute the biomass
maps of the pampa (Southern part of South America)
<b>#11</b> - DCP's Data
<b>#13</b> - Products primarily to the Brazilian southeast coast
<b>#14</b> - In the future
#16 - We still not have developed products
<b>#18</b> - We do not have proprietary data
<b>#19</b> - We upload ocean wave forecasts through CONAE
<b>#23</b> - Only when the MTF has the New satellite receiving
system. And human resources. (Specialized staff for these
tasks)
<b>#25</b> - We already do through services like RAMSAC and
SIRGAS
<b>#28</b> - It is the function of CONAE
<b>#34</b> - Yes, but we need more computational capacity
<b>#41</b> - We generate, rainfall and temperature estimated
from GOES images, weather and nowcasting models
#42 - NDVI EVI SST Clorofila (Sudamerica)
<b>#43</b> - I don't know
<b>#44</b> - Maybe, if there was a product that we are
generating that is of interest to others.
<b>#46</b> - Fog, nephanalisys and seawater temperature
products.

POSITIVE
CONDITIONAL
NEGATIVE

## <u>Question 12:</u> Would your institution be ready/considering to contribute to a Region III/IVwide data distribution system by allocating financial and technical resources?

Q12 - Institution ID / Comments
#1 - Probably just technical resources
<b>#5</b> - Yes, through the allocation of financial resources,
we could maintain a data distribution system to users of
the Southern Cone (southern Brazil, Paraguay, Argentina
and Uruguay) region
<b>#9</b> - We do not have financial or technical resources
avialable
<b>#13</b> - There is acquisition structure. Very interested in
contributing
<b>#14</b> - Only if we receive financial and technical resources
#16 - We do not have sufficient funds
<b>#18</b> - Yes, the data would be products of the original
data
<b>#23</b> - It depends on the institution's policies and
resources available. (Technical and human).
<b>#36</b> - Not likely due to budget constraints.
<b>#41</b> - For now there are no plans, however exist the
possibility and we'll consult with the director about it
#43 - Don't know
<b>#44</b> - Possibly but this would require more details.

POSITIVE
CONDITIONAL / LIMITED
NEGATIVE

# Question 13: Please provide any other comments, questions or concerns regarding your use of satellite data:

use of satemite data.
Q13 - Institution ID / Comments
<b>#1</b> -The MSG meteorological images currently used by FUNCEME are only used internally, within the institution, without operational distribution, in real time or almost real, by Internet or other means, without commercial purposes.
<ul> <li>#2 - The INMET has the capacity to receive data from satellites in polar orbit and geostationary (GOES and MSG). Recent investments have been made towards the adequacy of INMET stations to new satellites technologies in the X band, and with it, the polar orbit satellite receiving station recently updated and now operates in X/L Bands, which increased the capacity to receive and process data, from Aqua, Terra, NPP, MetOp and NOAA satellites. The new station is able to receive data from the FY3 and the new JPSS satellite series, however, processing will only be possible through software update (when available). With respect to the geostationary orbit satellite, the INMET currently operates with the GOES- 13 and MSG10.</li> <li>Both receiving systems, geostationary and polar, are able to export files in various formats, such as GeoTIFF, GRIB and HDF. Efforts are now focused on the suitability of the INMET website to the new products, and thus better satisfying the user requests.</li> </ul>
<b>#3</b> - http://www.lapismet.com/index.php?option=com_content&view=article&id=24&Itemid=38
# 4 - Apart from operational use in weather forecasting and monitoring, we are using satellite data to research and development of short-term forecast (nowcasting) systems, with the aim to monitor the risk of natural disasters such as landslides and floods.
<b>#6</b> - For the needs of applied research and development, as is the case UFLA, the best receiving system is the internet (ftp, http).
#9 - The satellite data received via GEONETCast comes in a format that we are not able to open. At the online users meeting at the end of 2013 we were informed that the data would come in the GeoTIFF format. This would greatly facilitate the use of data, and not just the visualization.
# 11 - We had doubts about the attached table that was sent and we want to ask you some questions, how can we contact you?
<b>#12</b> - There is a possibility of data collected by our station be stored in another physical location due to lack of space in the RRS?
<b>#14</b> - I would like to receive assistance to complete the installation of a EUMETCast station, and increase our collaboration (http://acrebioclima.net)
<b>#25</b> - * Our Space Geodesy and Astrometry (FCAG-UNLP) group primarily use GNSS for acedemic and research purposes, for example, in geodynamics studies.
<b>#28</b> - One of the main functions of CONAE is to promote the use of satellite information. To achieve that, the received data from Córdoba earth station pass through a series of certified processes to reach the user (from the operative to scientific). Having uplink/downlink with the users optimizes its service.
<b>#31</b> - The Chilean Meteorological Office currently receives data from NOAA, GOES, TERRA and AQUA satellites directly from earth antennas, using Seaspace services.
#35 - Currently on Aruba we are receiving LDM data from UCAR/UNIDATA, through a high speed internet connection. The data is pretty much the same as the NOAAPORT data being pushed on SES Americom SES-1. Unfortunately NOAAPORT data through Satellite is not available for Aruba. From experience we know that internet data is never as reliable as satellite feeds, it is therefore highly recommended to add NOAAPORT data to Geonetcast. Internet feeds can be disrupted through damage on the cable, errors at the ISP servers and many other little things. Currently the WIFS and GIFS feeds are only pulled type and not pushed like NOAAPORT (http://www.nws.noaa.gov/noaaport/html/noaaport.shtml). When data is being pulled compared to being pushed it also creates some delay.
<b>#46</b> - Under the inherent responsibility of the Volcanic Ash Alert Center (VAAC) in Buenos Aires, it is imperative to receive satellite images in a higher frequency in our region, especially over high latitudes.

#### **APPENDIX F**

## LIST OF ACRONYMS

(Note that the <u>WMO OSCAR (Observing Systems Capability Analysis and Review tool)</u><sup>1</sup> provides extensive detail on satellite systems and instruments.)

#### **QUESTION 3A:**

GOES-E	Geostationary Operational Environmental Satellite – EAST (NOAA)
GOES-W	Geostationary Operational Environmental Satellite – WEST (NOAA)
METOP	Meteorological operational satellite (EUMETSAT)
CBERS	China-Brazil Earth Resources Satellite (CAST, INPE)
POES	Polar Operational Environmental Satellite (NOAA)
DMSP	Defense Meteorological Satellite Program (USA)
FY	Feng-Yun Satellite (CMA)
NPP	National Polar-orbiting Partnership (NOAA, NASA)
SPOT	Satellite Pour l'Observation de la Terre (Spot Image)
GOSAT	Greenhouse Gases Observing Satellite (JAXA)
SAC	Satelite de Aplicaciones Científicas-D (CONAE, NASA)
SMOS	Soil Moisture and Ocean Salinity Satellite (ESA)
SAR	Synthetic Aperture Radar
TRMM	Tropical Rainfall Measuring Mission (JAXA/NASA)
HY	Hai Yang Satellite (CAST)
COSMIC	Constellation Observing System for Meteorology, Ionosphere & Climate (NSPO, NOAA, UCAR)

#### **QUESTION 3B:**

GOES-R	Geostationary Operational Environmental Satellite – R Series (NOAA)
METOP	Meteorological operational satellite (EUMETSAT)
FY	Feng-Yun Satellite (CMA)
GCOM	Global Change Observation Mission (JAXA)
SMAP	Soil Moisture Active Passive (NASA)
ADM-Aeolus	Atmospheric Dynamics Mission Aeolus (ESA)
GMP	Global Precipitation Measurement (NASA)
Jason-CS	Jason-Continuity of Service (EUMETSAT)

#### **QUESTION 6A/B:**

- DVB-S
- Digital Video Broadcasting Satellite Digital Video Broadcasting Satellite Second Generation DVB-S2
- Guaranteed Time Slot GTS
- File Transfer Protocol FTP
- HTTP Hypertext Transfer Protocol

<sup>&</sup>lt;sup>1</sup> <u>http://www.wmo.int/oscar</u>

## APPENDIX G DATA REQUIREMENTS TABLE

				INFORMATIC	N FROM PR	OVIDERS						ι	USER REQUIREMENTS				
#	Product Name	Data Provider	Data characteristics	Format	Data distribution	Geographical area	Frequency	Size (kB)	size comment	Format expected in the Future	FINAL Size (compressed) - kB	Basic Application (defined by user)	Priority		Timeliness (min)	Required data rate (kb/s)	
1	GOES imagery over the Region - A		GEO satellite, channel VIS, WV, IR, Resolution 4km	level 1B original from Satellite Operator		SAM	15 - 30 minutes	16500	three images	Geotiff	8250						
		INPE	GOES images, channel VIS, WV, IR, Resolution 4km/ rectangular projection	level 1B original from Satellite Operator		SAM	15 - 30 minutes	16500	three images	Geotiff	8250	1)Product and Image	P1	Real	15	73.3	
		NOAA NESDIS	GOES images, channel VIS, WV, IR, Resolution 4km/ rectangular projection	LRIT		3AM (full disk)	3 hour	3000	3 images	LRIT	3000	generation.		time		10.0	
		EUMETSAT	GOES images, channel VIS, WV, IR, Resolution 4km/ rectangular projection	LRIT	EUMETCast- Americas	3AM (full disk)	Hourly	3000	3 images	LRIT	3000						
2	GOES imagery over the Region - B		Projection	tiff image		SAM	30 minutes	2100	three images	Geotiff	1050						
		(TO BE COMPLETED BY PROVIDER 1)	ETC.									warning (+Synoptic	P1	real		28.0	
		(TO BE COMPLETED BY PROVIDER 2)	ETC.									analysis)	FI	time	5	20.0	
		ETC.															
3	GOES imagery over the Region - C		GEO satellite, other channels	level 1B original from Satellite Operator		SAM	30 minutes	5500	GOES(+1 ch South America)	Geotiff	2250	1) Product and Image generation	P2	Real time	10	30.0	

		ETC.													
4	GOES imagery from other regions		GEO satellite, channel IR Resolution 4km	level 1B original from Satellite Operator	to be defined	3 hours	5500	One ch/ additional GEO Sat.	Geotiff	2250	1)Product and Image generation.	P1	Real Time	20	15.0
5	MSG imagery over the Region - A		GEO satellite, channel VIS, WV, IR. Resolution 4km	level 1B original from Satellite Operator	30N, 30S, 50W, 50E	15 – 30 minutes	40500	six channels compress	Geotiff	40500	1)Product and Image generation	P1	Real time	10	540.0
6	MSG imagery over the Region - B		GEO satellite, channel VIS, WV, IR. Resolution 12km	tiff image	15N, 37S, 71W, 25E	30 minutes	2100	three images	Geotiff	1050	synoptic Analysis	P1	Real time	10	14.0
7	MSG imagery over the Region - C		GEO satellite, other channels	level 1B original from Satellite Operator	60N, 60S, 60W, 60E	30 minutes	13500	full disk one channel	Geotiff	6750	1)Product and Image generation.	P2	Real time	10	90.0
8	Regional Wind vectors from GEO - A		Low,middle, and high level. Low resolution.	Tiff mage	SAM	3 hours	2100	3 images	Geotiff	1050	Synoptic analysis	P1	real time	10	14.0
9	Regional Wind vectors from GEO - B		From IR, WV, VIS and 3.9 Retrieval zonal, meridional, height and quality indicator	BUFR	SAM	3 hours	8000	four images (4 channels)	BUFR	8000	Product generation. Synoptic analysis Assimilation	P1	real time	30	35.6
10	Global Wind vectors from GEO		From IR, WV, VIS and 3.9 channels. Retrieval zonal, meridional, height and quality indicator	BUFR	Global	3 hours	40000	(5 satellites)	Bufr	40000	Assimilation	P3	real time	60	88.9
11	Polar regions Wind vectors from LEO - A		Retrieval zonal, meridional, height and quality indicator	BUFR	POLAR	3 hours	7000		Bufr	7000	Synoptic analysis Assimilation	P1	real time	30	31.1
12	Polar regions Wind vectors from LEO - B		Low resolution. Retrieval zonal, meridional, height and quality indicator	Tiff image	POLAR	3 hours	6000		Geotiff	3000	Synoptic analysis	P1	real time	30	13.3

13	Global Radio- occultation sounding	Retrieval profiles	BUFR	Global	1 hour	10000		Bufr	10000	Product generation. Assimilation	P1	real time	40	33.3
14	Global hyperspectral Sounding	RARS Hyperspectral (IASI and CrIS)	level 1C, original from satellite operator	Global	30 minutes	21000	one pass	Bufr	21000	Product generation. Assimilation	P3	real time	10	280.0
15	Global operational LEO sounding	RARS Data (NOAA / METOp)	(level 1c data in BUFR)	Global	30 minutes	1500	one pass	Bufr	1500	Assimilation	P1	real time	10	20.0
16	GEO sounding channels over the Region	(full spatial resolution)	level 1b original from satellite operator	SAM	2 hours	380	one satellite	Bufr	380	Product and Image generation. Assimilation	P3	real time	10	5.1
17	GEO sounding over other regions	(full spatial resolution)	level 1b, original from satellite operator	to be defined	2 hour	760	GOES E and W	Bufr	760	Product and Image generation. Assimilation	P3	real time	10	10.1
18	Regional LEO MW Imagery for precipitation	(operational and R&O), (Ex: NOAA, DMSP and METOp)	Level 1b, original from satellite operator	SAM	3 hours	5500	(one granule)	Bufr	5500	Assimilation	P1	real time	10	73.3
19	Regional Data Operational LEO	3.9, 10 and 11u channels Full resolution imagery (NOAA-METOP – FY)	level 1b, original from satellite operator	SAM	3 hours	45000		Geotiff	22500	Product and Image generation.	P1	real time	30	100.0
20	Rainfall Nowcasting	(2 hour forecasts based on GOES satellite data) - Regional Coverage	tiff image low resolution	SAM	30 minutes	700		Geotiff	200	Warning (+Synoptic analysis)	P1	real time	5	5.3
21	Regional Rainfall Satellite	Rainfall Satellite (based on GOES satellite data)	tiff image low resolution	SAM	30 minutes	400		Geotiff	200	Synoptic analysis	P1	real time	10	2.7
22	Regional Precipitation	accumulated daily	tiff image low resolution	SAM	daily	400		Geotiff	200	Synoptic analysis	P1	real time	20	1.3
23	Total Precipitable Water	Regional LEO satellite	tiff image low resolution	SAM	3 hours	400		Geotiff	200	Synoptic analysis	P1	real time	20	1.3

24	Lightning Discharge Images	Regional GEO satellite and lightning detector network	tiff image low resolution	SAM	1 hour	400		Geotiff	80	Synoptic analysis	P1	real time	10	1.1
25	Stability index	Regional LEO satellite	tiff image low resolution	SAM	3 hours	400		Geotiff	100	Synoptic analysis	P1	real time	10	1.3
26	GEO Fire detection	(from GOES satellite) -	ASCII – time, latitude and longitude(CAP)	SAM	30 minutes	70		ASCII (CAP)	70	Warning	P1	real time	3	3.1
27	LEO Fire detection	(mosaics form NOAA, accumulated spots) -	tiff image low resolution	SAM	daily	400		Geotiff	50	Product generation	P1	real time	30	0.2
28	SST - A	Global LEO satellite - 50km	image tiff – low resolution	Global	3.5 days	700		Geotiff	350	Synoptic analysis	P1	no real time	50	0.9
29	SST - B	Regional LEO satellite	netcdf	SAM	daily	3000	South Am region, mosaic	Geotiff	1500	Product generation.	P1	no real time	40	5.0
29a	SST - C	Regional LEO satellite	netcdf	SAM	daily	3000	South Am region, mosaic	HDF	3000	Assimilation	P1	no real time	40	10.0
30	Cloud Top Pressure	GOES Imagery	tiff image low resolution	SAM	30 minutes	2100	three images	Geotiff	1050	warning (+Synoptic analysis)	P1	Real time	5	28.0
31	Cloud Classification	Regional GOES Imagery	tiff image low resolution	SAM	every 30 minutes	400		Geotiff	200	synoptic analysis	P1	real time	30	0.9
32	Regional Cloud analysis	Regional GOES Imagery	level 2	SAM	30 minutes	13000	image size	Geotiff	6500	Product and Image generation.	P1	real time	15	57.8
33	Global Cloud analysis - A	Global GOES Imagery	level 2	Global	3 hours	65000	(5 satellites)	Geotiff	32500	Product and Image generation.	P2	real time	60	72.2
33a	Global Cloud analysis - B	Global GOES Imagery	level 2	Global	3 hours	65000	(5 satellites)	HDF	65000	Assimilation	P3	real time	60	144.4
34	Turbulence	From forecast model	Bufr	SAM	3 hours	400		Bufr	400	Product generation	P1	real time	30	1.8
35	Synthetic Aperture Radar	(SAR) images	tiff image low resolution	to be defined	daily	400		Geotiff	200	Synoptic analysis	P1	real time	50	0.5

36	Soil moisture - A	Regional LEO satellite (AQUA/AMSR-E)	image tiff – low resolution	SAM	daily	3000		Geotiff	1500	Synoptic analysis	P1	no real time	40	5.0
37	Soil moisture - B	Regional LEO satellite (AQUA/AMSR-E)	Bufr	SAM	daily	3000		Bufr	3000	Assimilation	P1	no real time	40	10.0
37a	Soil moisture - C	Regional LEO satellite (ASCAT, SMOS, SMAP)	Bufr	SAM	daily	3000		Bufr	3000	Assimilation	P1	no real time	40	10.0
38	Volcanic ash - A	Regional LEO satellite	tiff image low resolution	SAM	daily – when it is detected	70		Geotiff	50	Warning	P1	real time	3	2.2
38a	Volcanic ash - B	Regional LEO satellite	tiff image low resolution	SAM	daily – when it is detected	70		Ascii CAP	50	Warning	P1	real time	3	2.2
39	Number of Days without Rain	Regional LEO and GEO satellites	tiff image low resolution	SAM	daily	400		Geotiff	100	Synoptic analysis	P1	real time	10	1.3
40	Ultra Violet Index		tiff image low resolution	SAM	every 30 minutes	400		Geotiff	100	Synoptic analysis	P1	no real time	50	0.3
41	Land Surface temperature	Regional GEO satellite	tiff image low resolution	SAM	every 30 minutes	400		Geotiff	100	Synoptic analysis	P1	no real time	50	0.3
42	R&O LEO Imagery	VIS to IR imagery Regional Data – (MODIS)	level L1b (HDF)	SAM	6 hours	50000	(granule)	Geotiff	25000	Product and Image generation.	P2	real time	50	66.7
43	Global LEO Scatterometer sensors	Retrieval Winds	BUFR	Global	3 hours	24900	(three granules	Bufr	24900	Assimilation	P2	real time	30	110.7
44	Ocean surface altimetry - A	Regional (Atlantic and Pacific) LEO satellite altimeter sensor	Retrieval altimetry level 2	SAM	6 hour	680		Bufr	680	Product generation Assimilation	P3	no real time	40	2.3
45	Ocean surface altimetry - B	Global LEO satellite altimeter sensor	Retrieval altimetry ASCII	Global	daily	10200	(15 granules)	Bufr	10200	Product generation. Assimilation	P3	no real time	60	22.7

-													
46	Oceanic chlorophyll	Global LEO satellite - Modis	tiff image low resolution	Global	daily	9000	Geotiff	4500	Synoptic analysis	P3	real time	50	12.0
47	Surface Solar and Earth radiation	Regionall LEO satellite - NOAA	tiff image low resolution	SAM	3 hours	400	Geotiff	200	Synoptic analysis and applications	P3	real time	10	2.7
48	Ice and snow extent	Special Sensor Microwave Imager/Sounder (DMSP/SSMIS)	tiff image low resolution	SAM	daily	400	Geotiff	200	Synoptic analysis	P3	no real time	50	0.5
49	Ozone	(sensor SBUV/2, GOME).	tiff image low resolution	SAM	daily	400	Geotiff	200	environmental analysis	P3	real time	50	0.5
50	Fog	1 Km NOAA/MODIS	tiff image low resolution	SAM	daily	400	Geotiff	200	synoptic analysis	P3	real time	30	0.9
51	Vegetation index - A	Global LEO satellite (VGT and Modis)	Level 2	Global	10 days	15000	Geotiff	12000	Product generation.	P3	no real time	120	13.3
51a	Vegetation index - B	Global LEO satellite (VGT and Modis)	Level 2	Global	10 days	15000	HDF	15000	Assimilation	P3	no real time	120	16.7
52	Vegetation index - C	Global LEO satellite (VGT and Modis)	tiff image low resolution	Global	every 15 days	200	Geotiff	180	Synoptic analysis	P3	no real time	50	0.5

Geographic	al area legend:
------------	-----------------

3AM (3 Americas)

SAM (South America) - 10N, 55S, 110W, 25W

SCA (South and Central Americas)

GLOBAL (Global coverage)

POLAR (Polar region)

TOTAL	P1	
=		1042.3



TOTAL	P3	
=		600.6

TOTAL	
IOTAL	1982 4
GERAL	1302.4
OLIVAL	